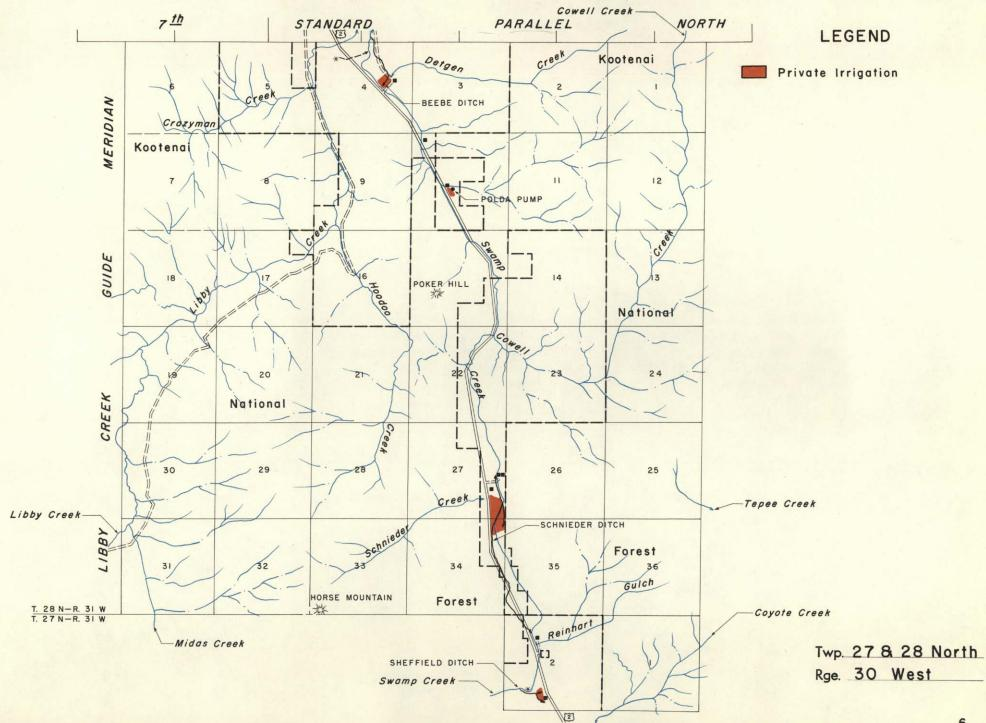
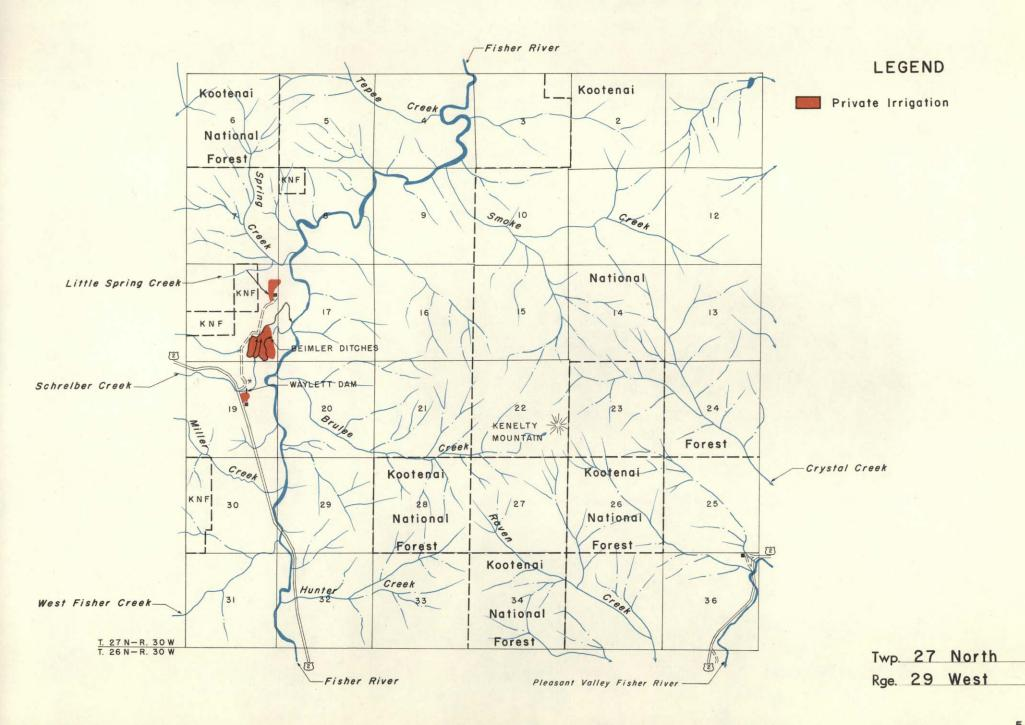
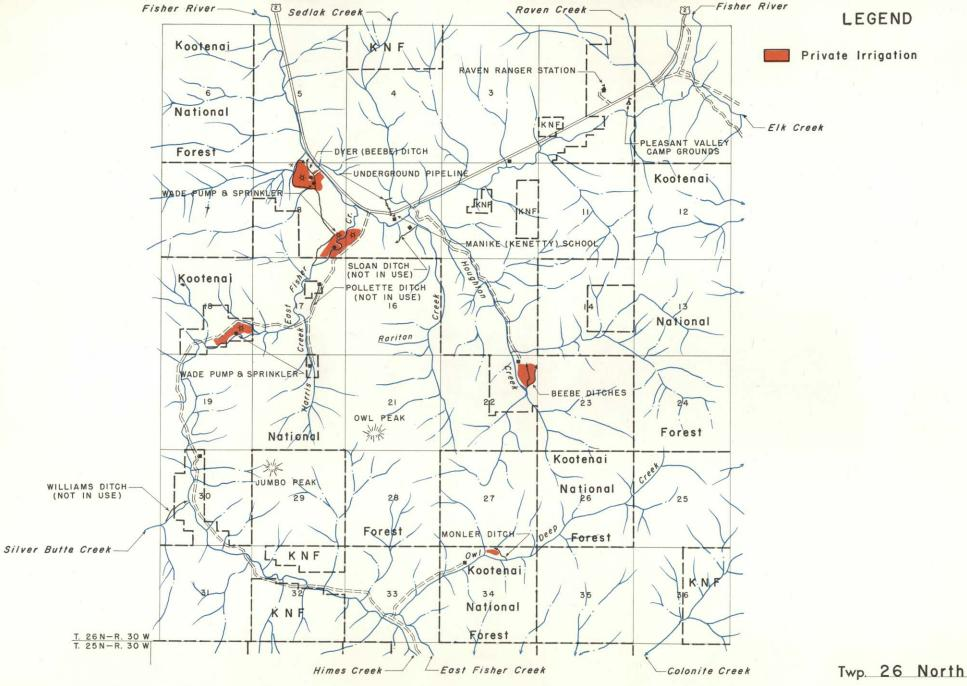
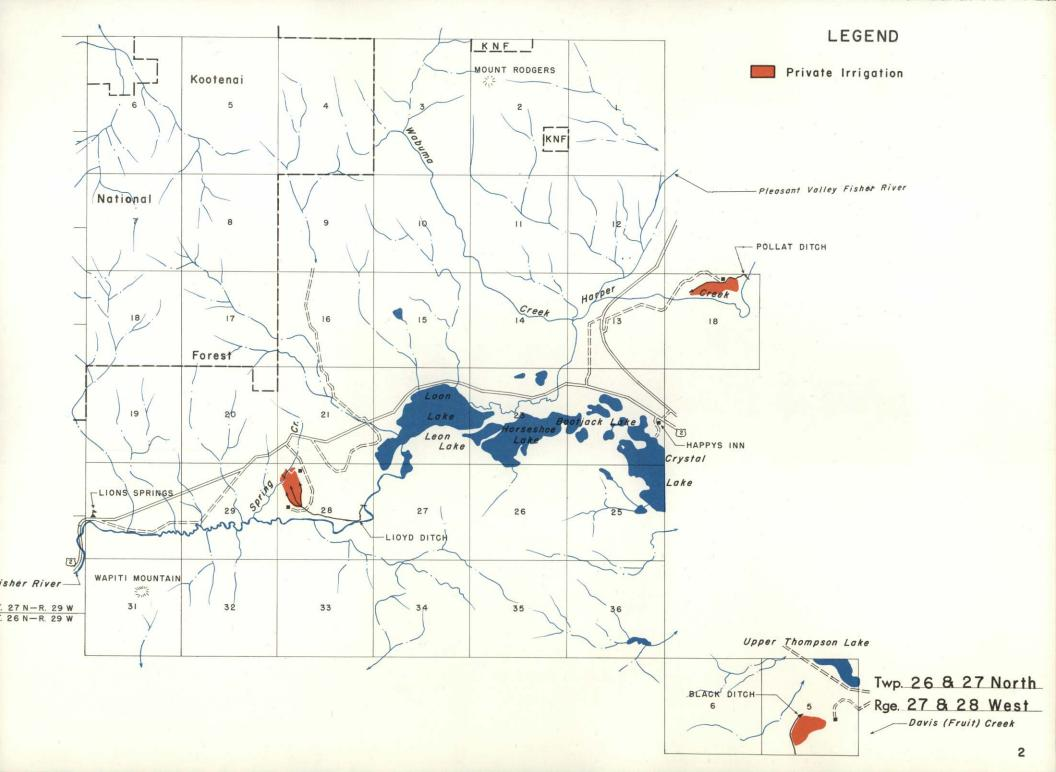
Attachment 4: Historic Irrigation Mapping

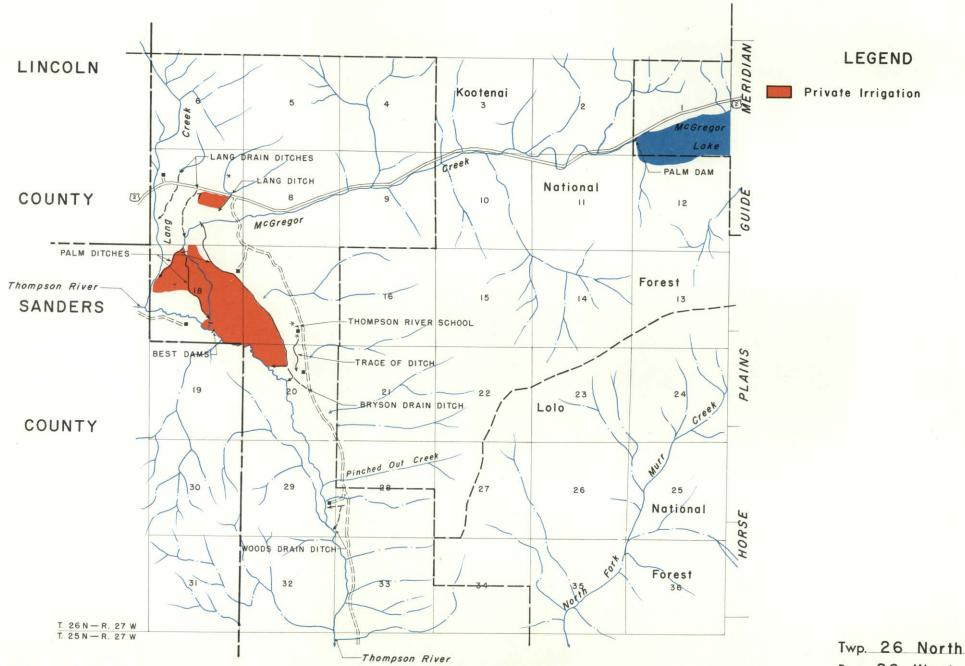




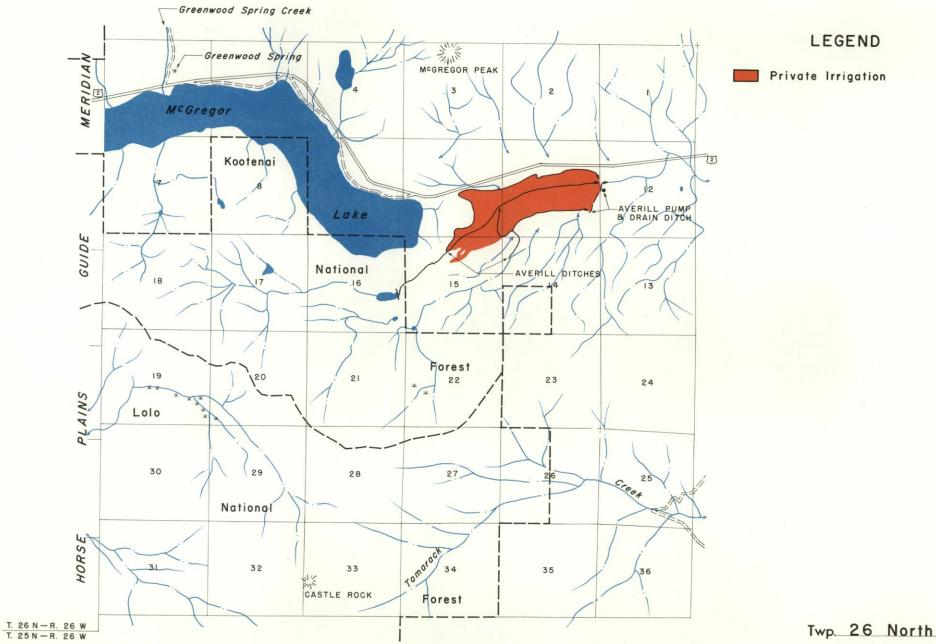


Twp. 26 North Rge. 29 West

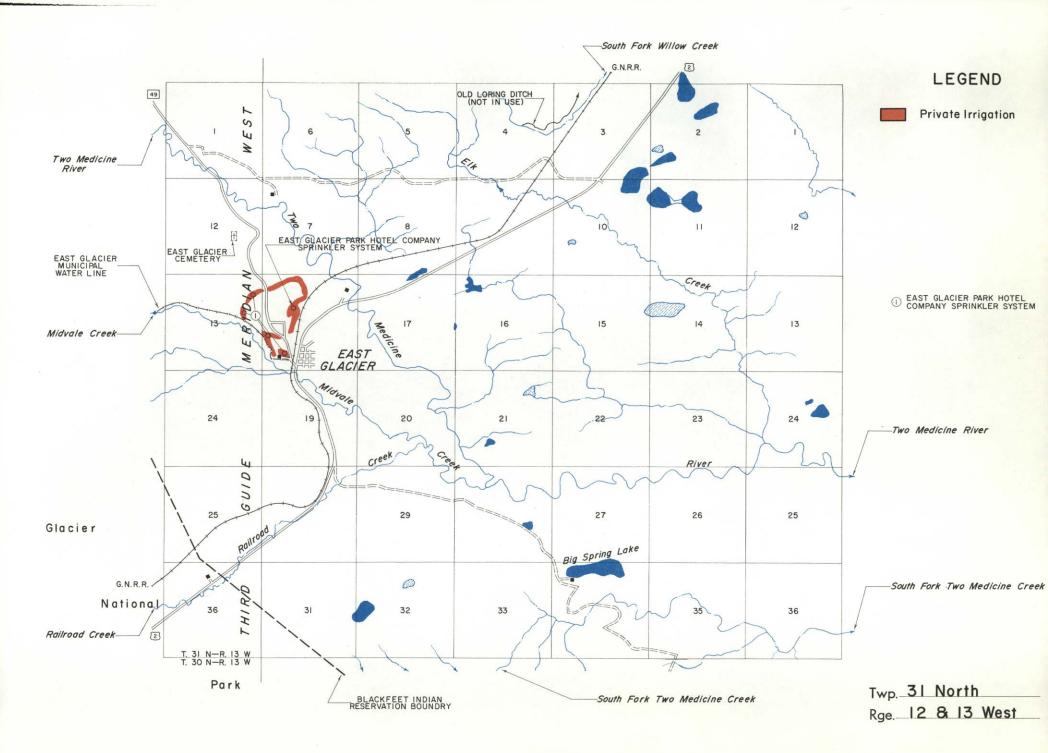


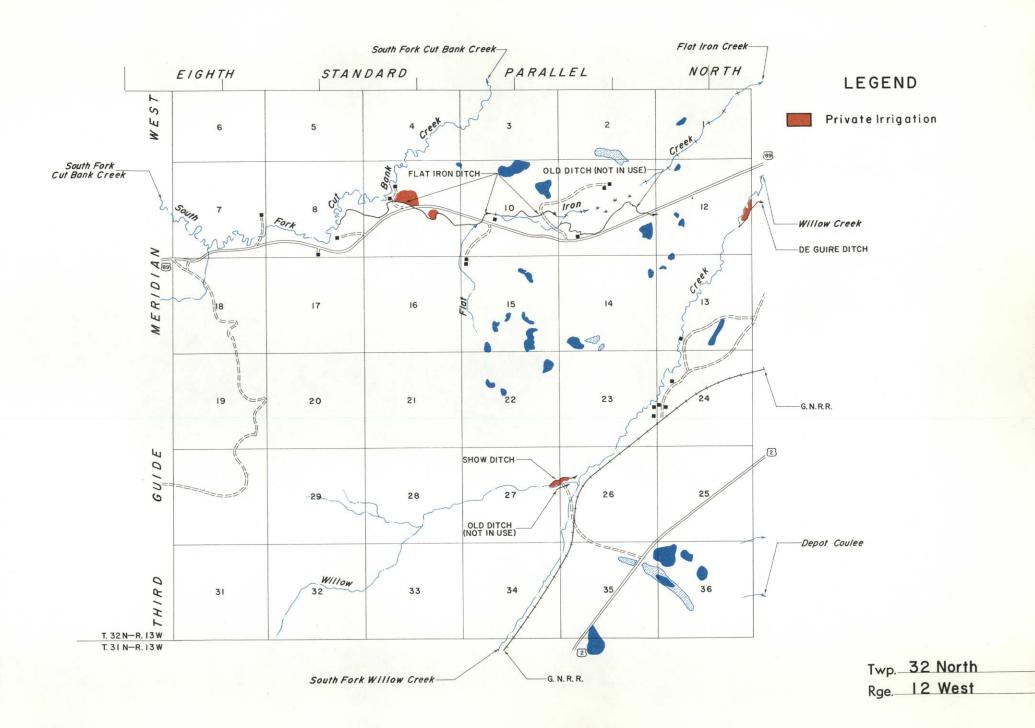


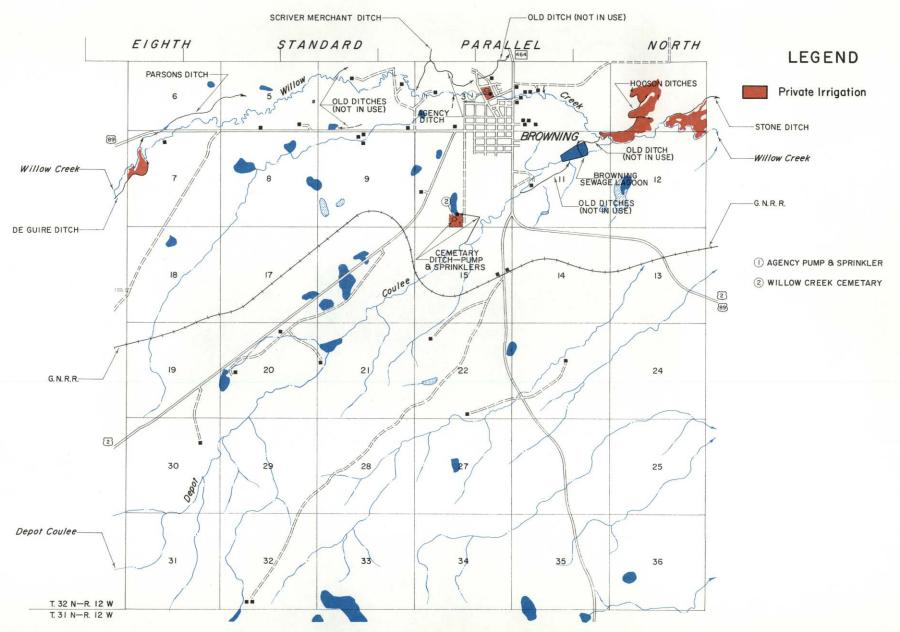
Rge. 26 West



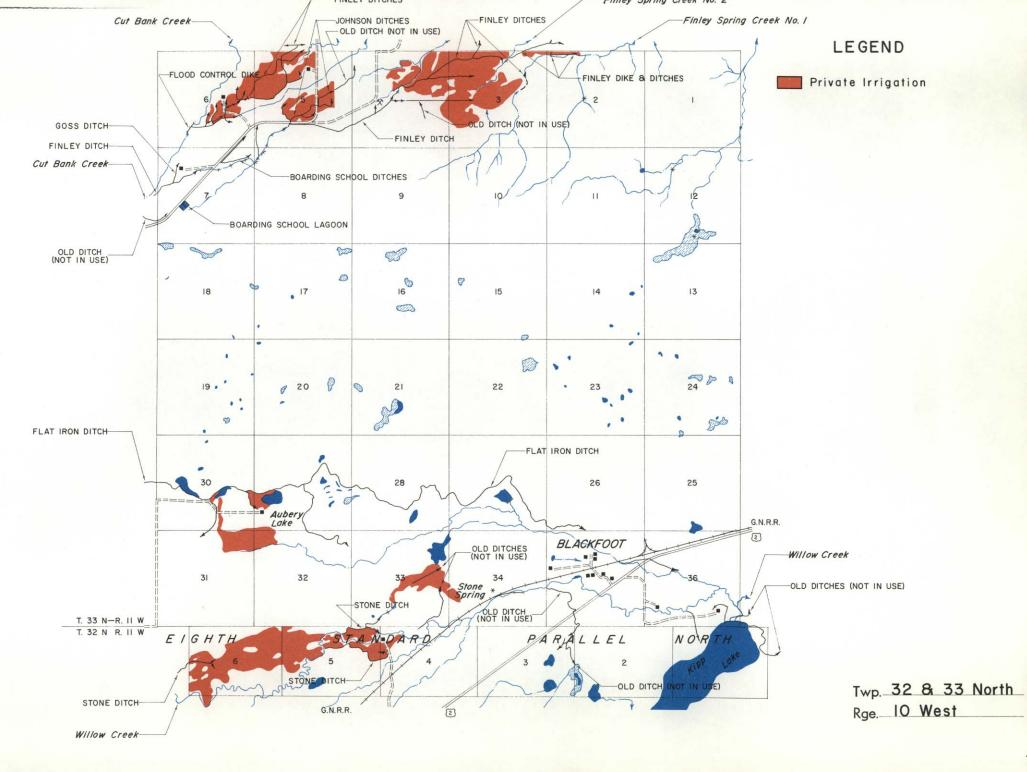
Rge. 25 West

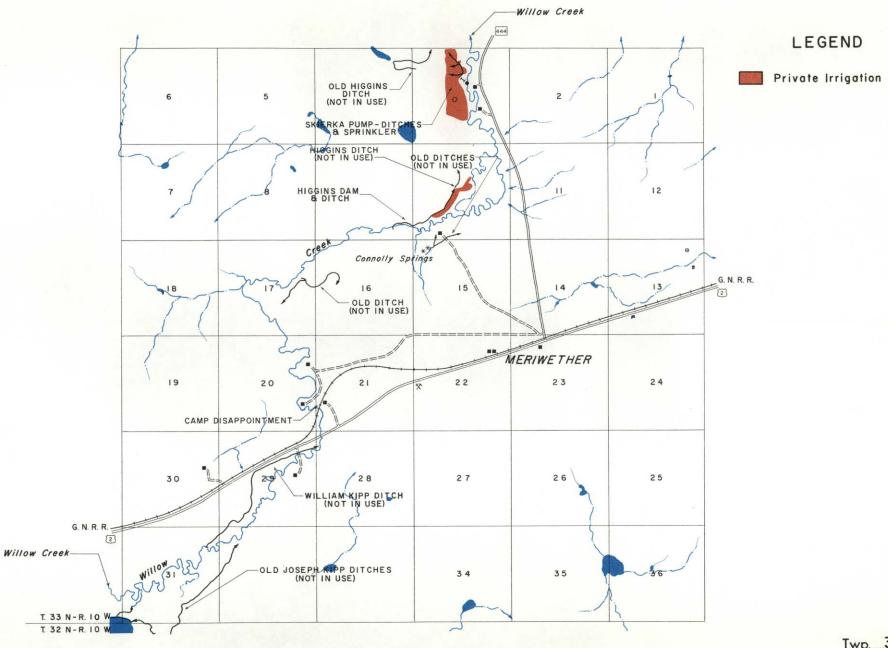




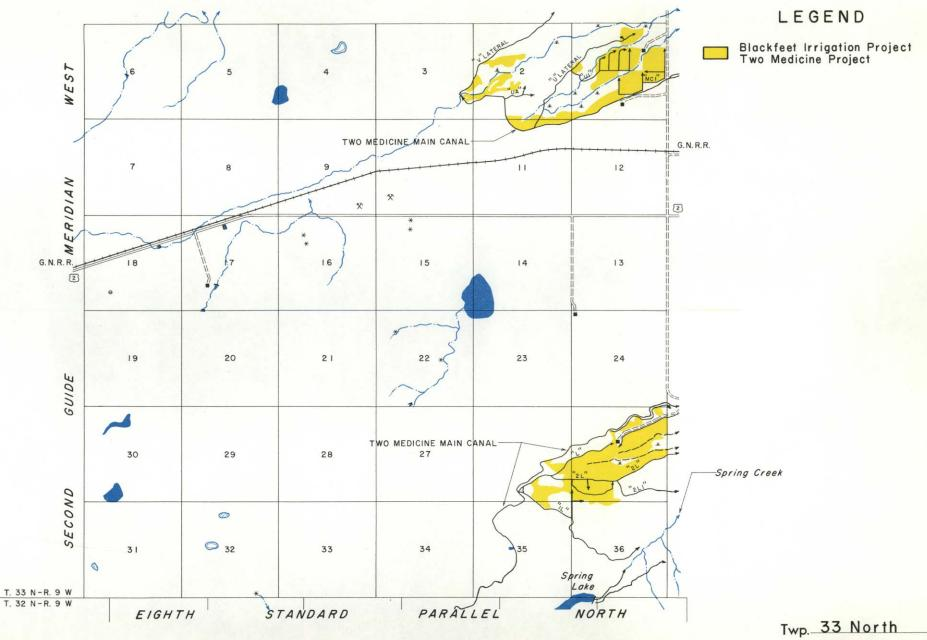


Twp. **32 North** Rge. 11 **West**

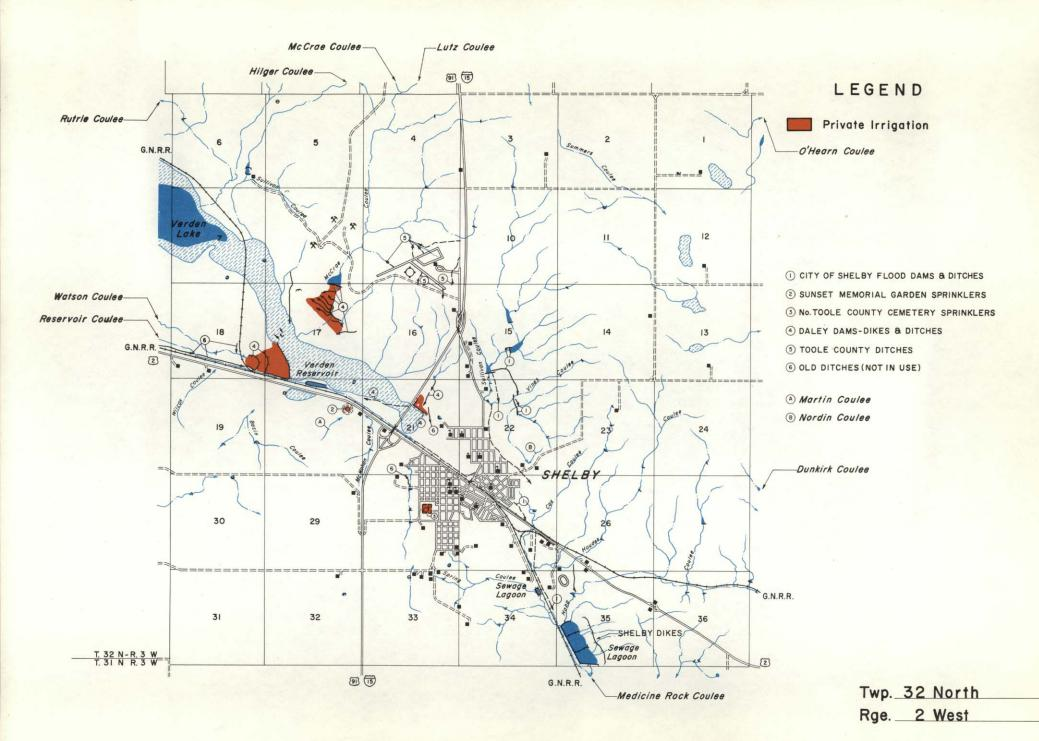




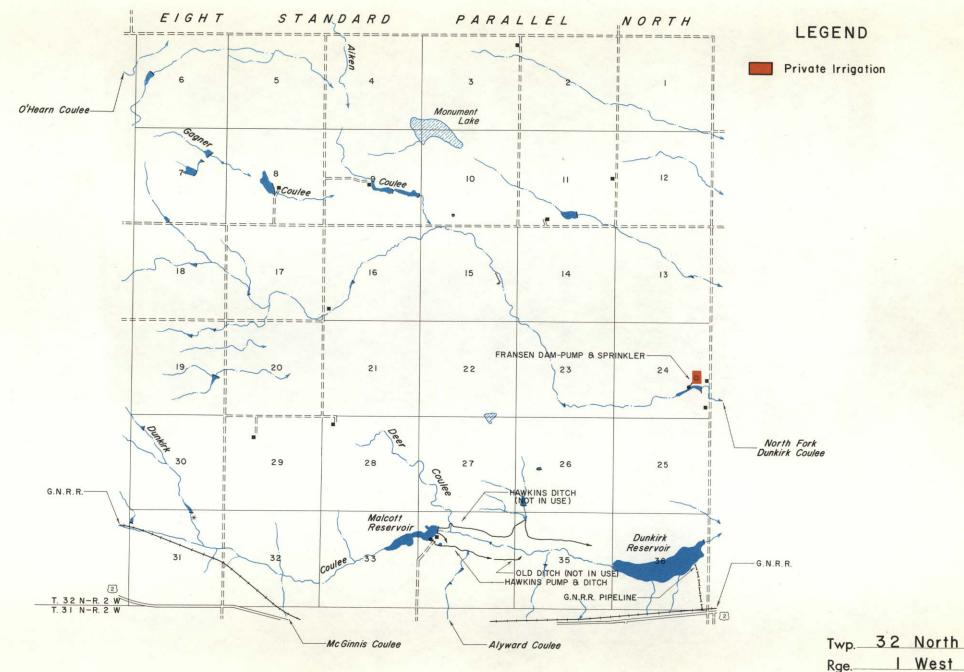
Twp. 33 North Rge. 9 West



Rge. 8 West



.

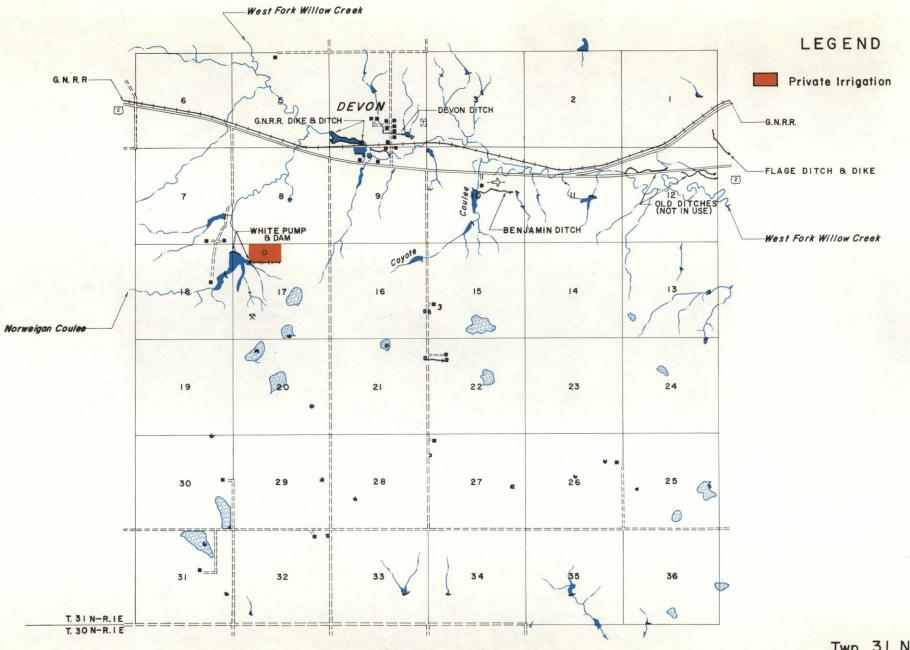


.

.

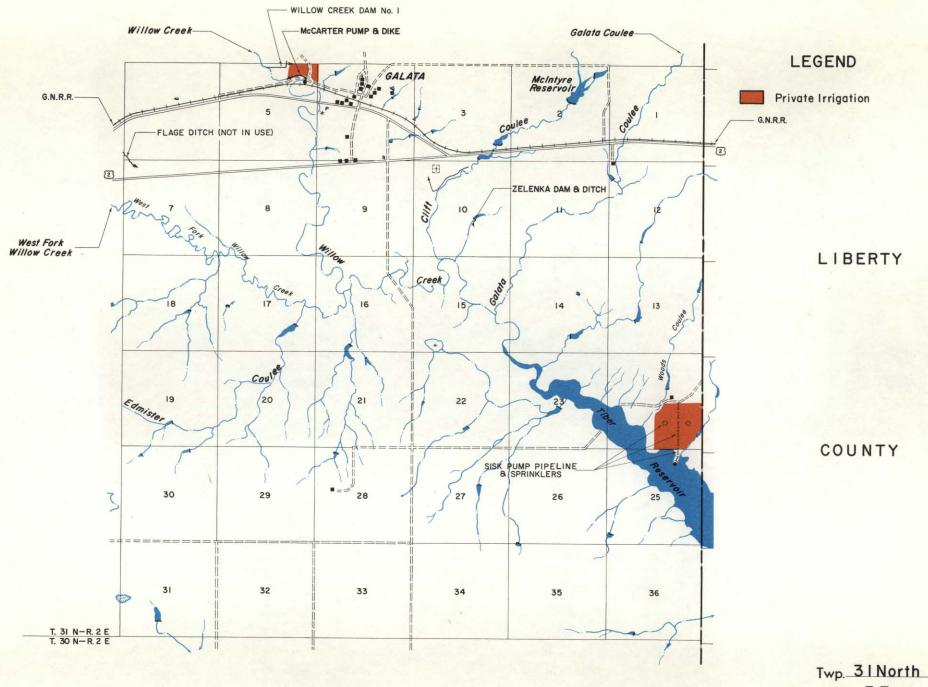
West

*



. .

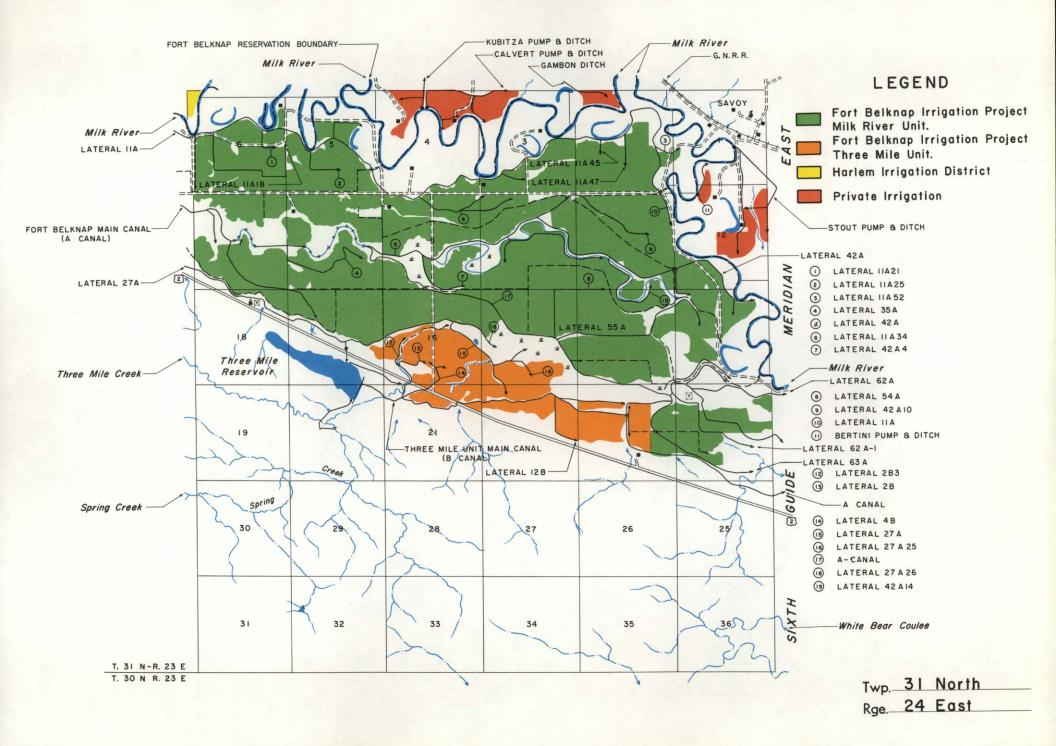
Twp. 31 North Rge. 2 East



.

٠

Rge. 3 East

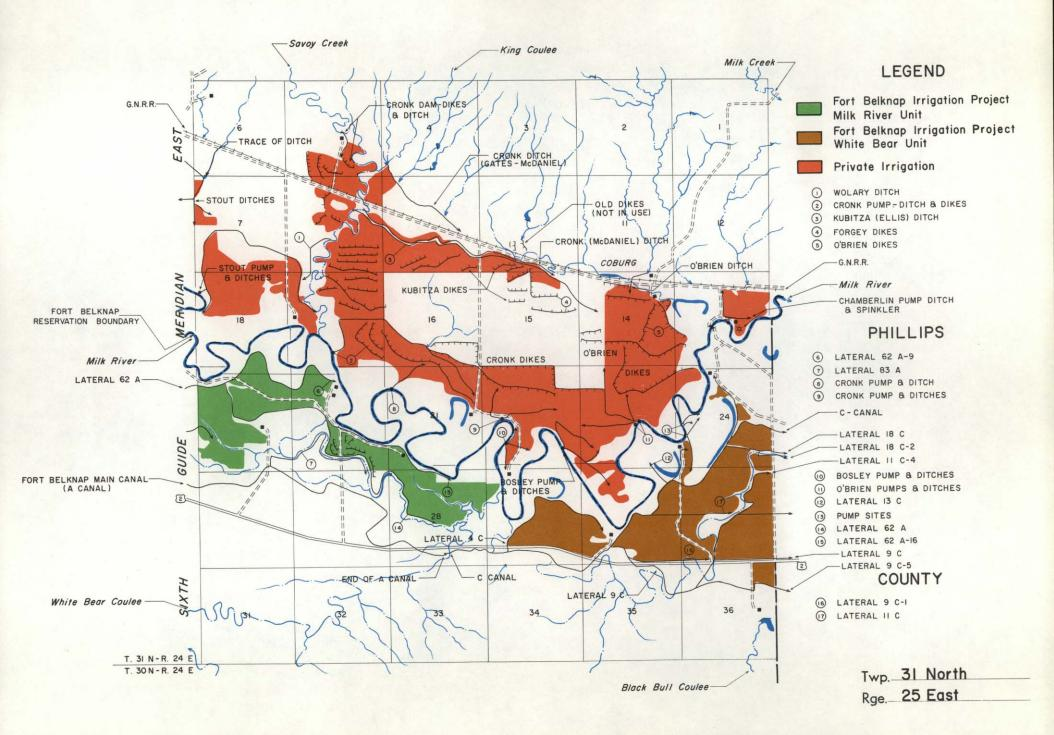


. .

.

.

*

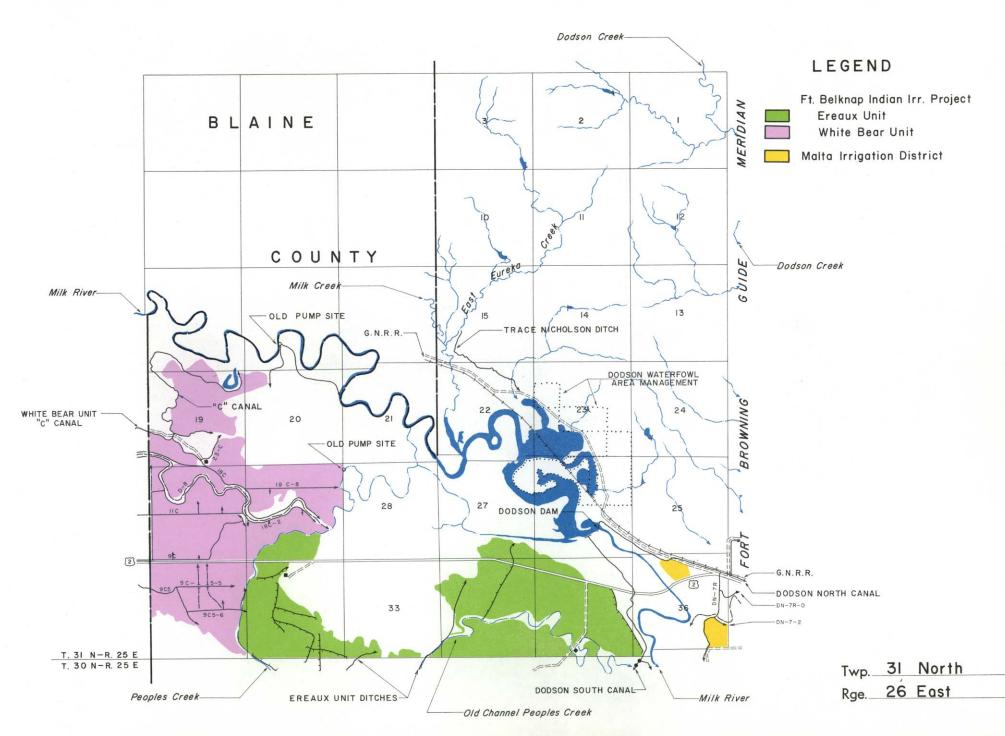


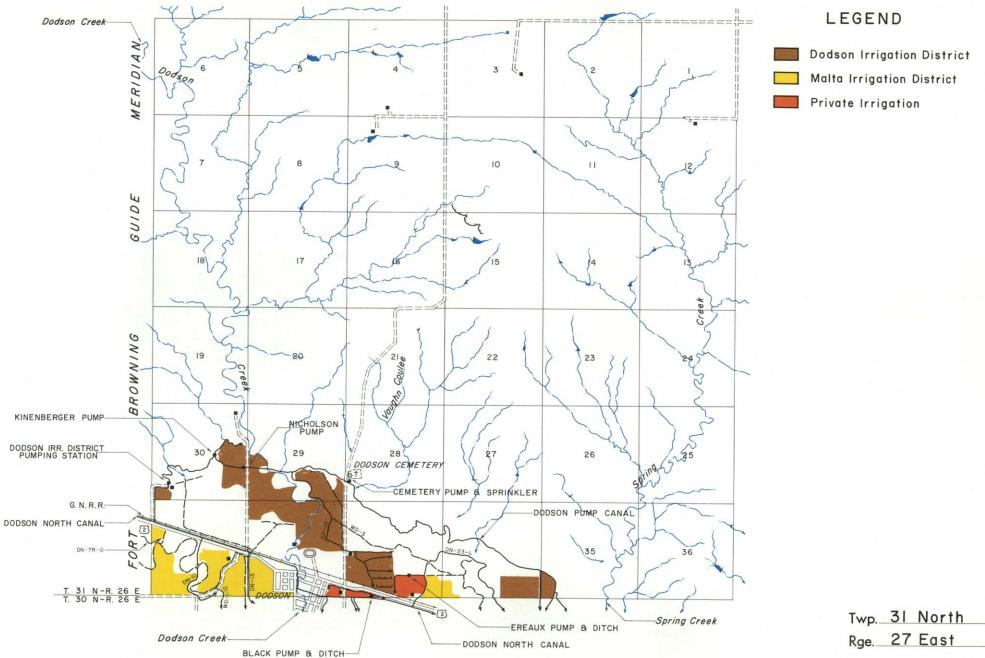
.

.

.

.

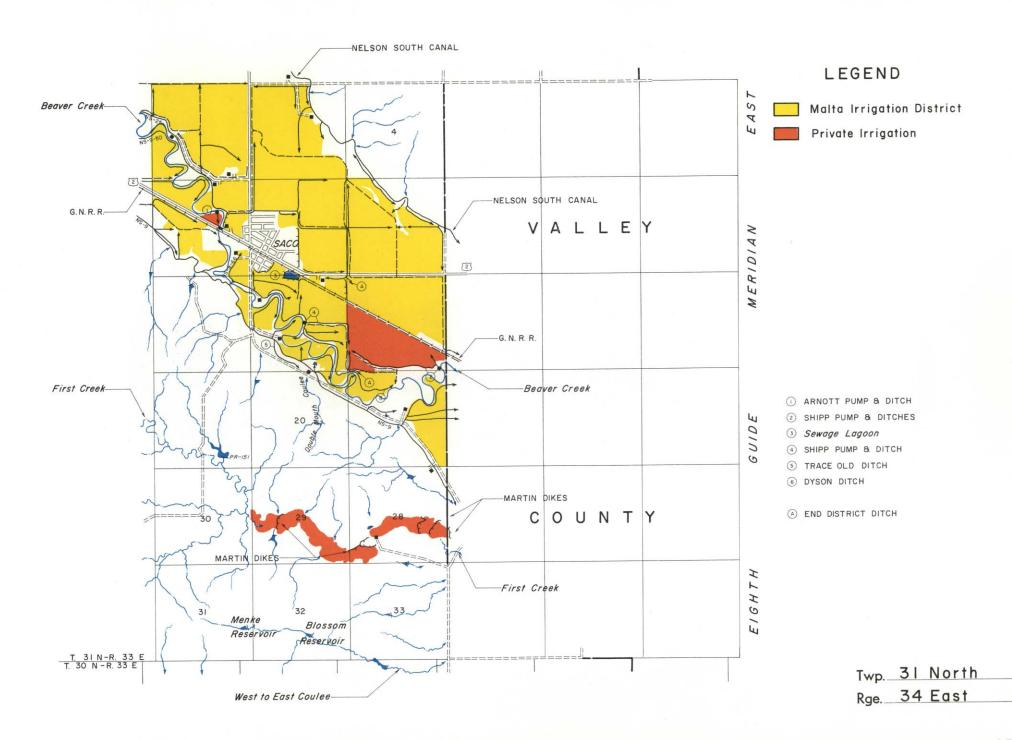


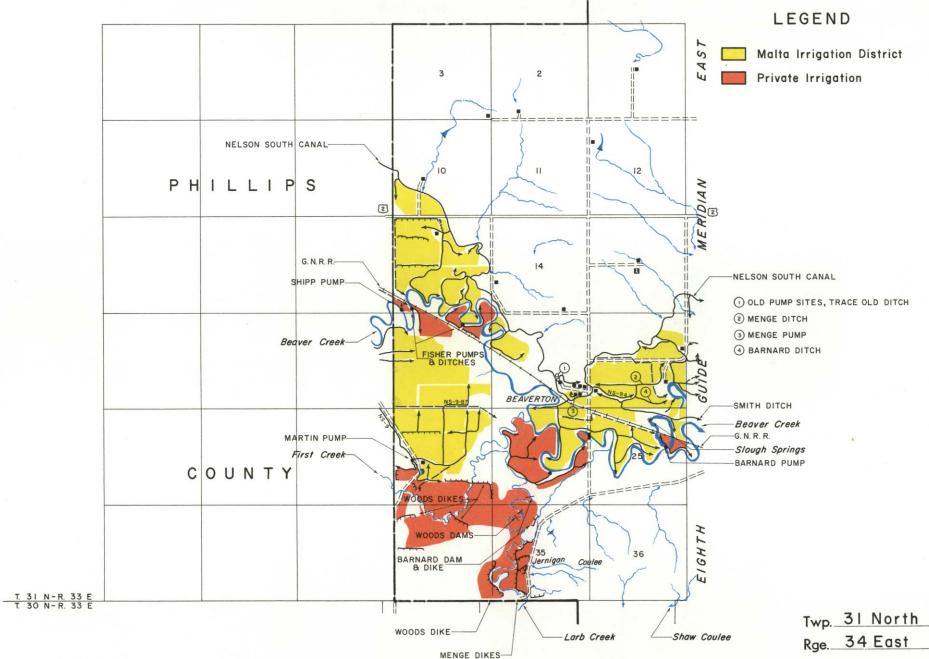


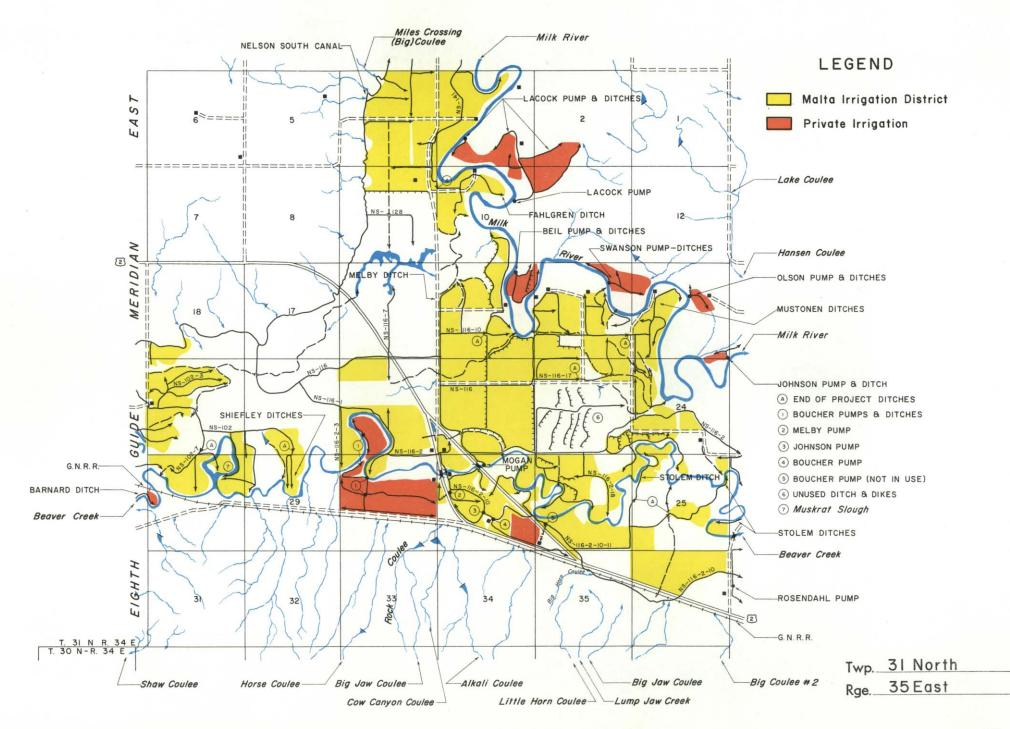
.

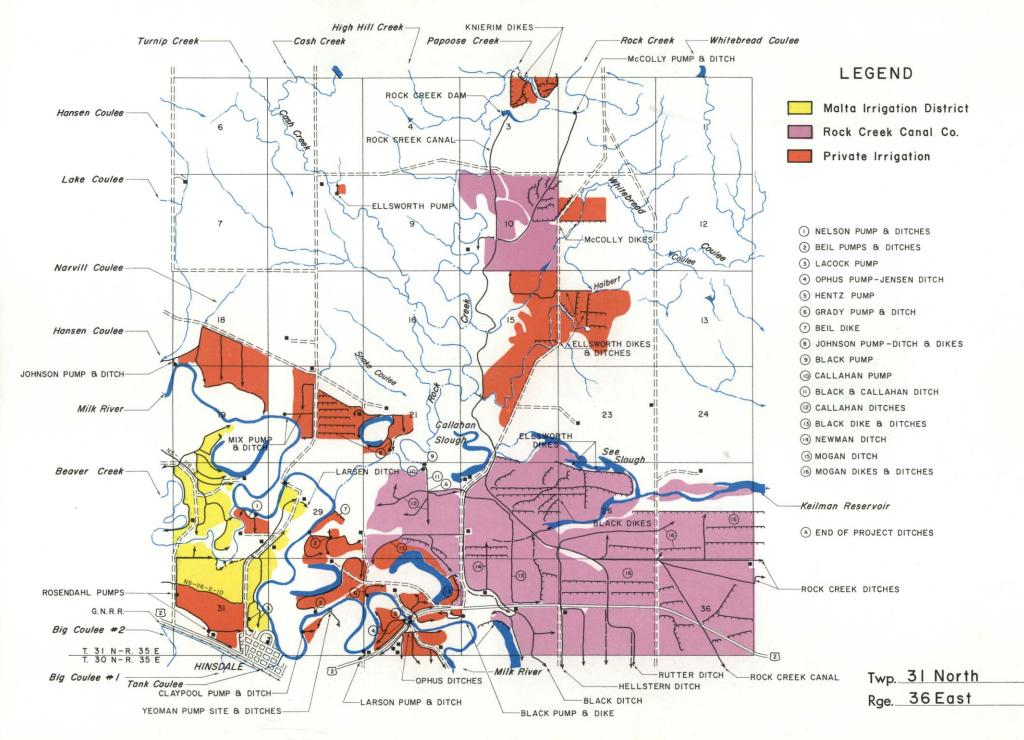
50

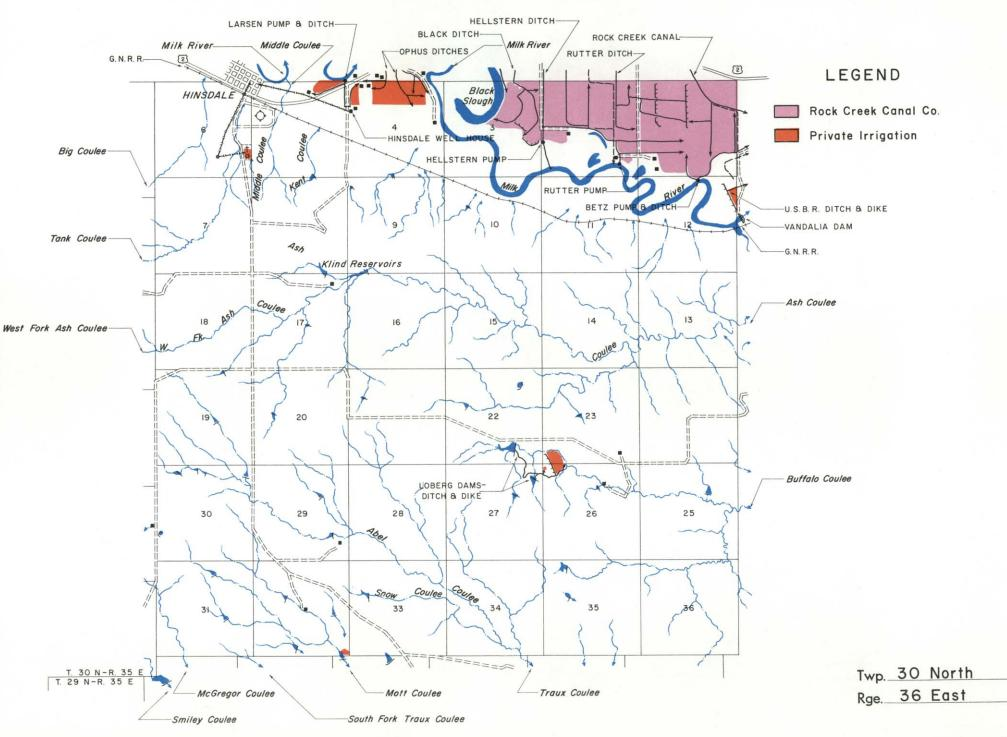
.

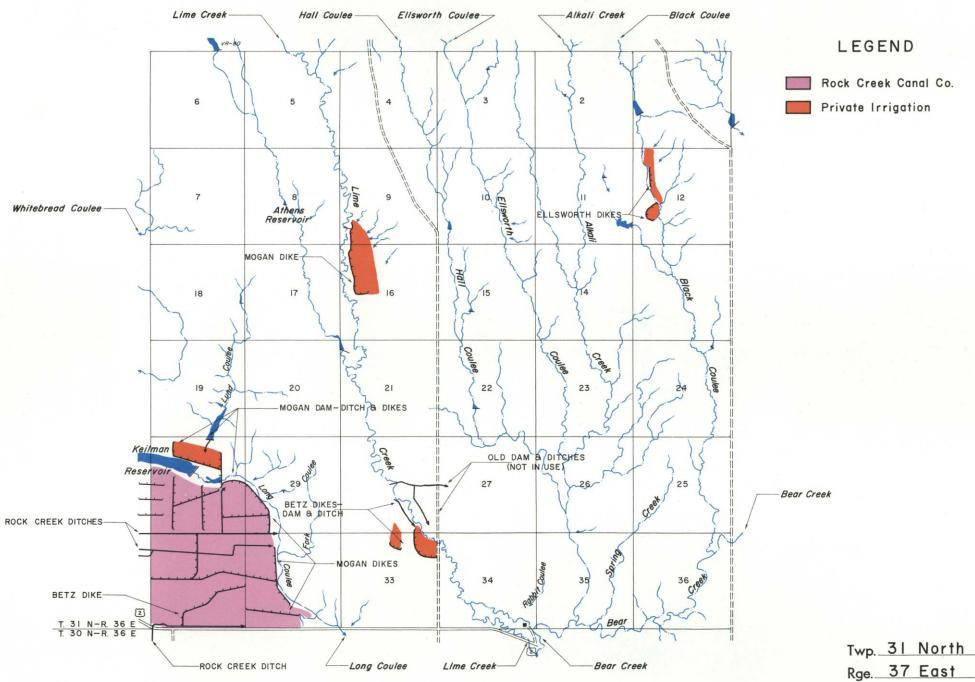


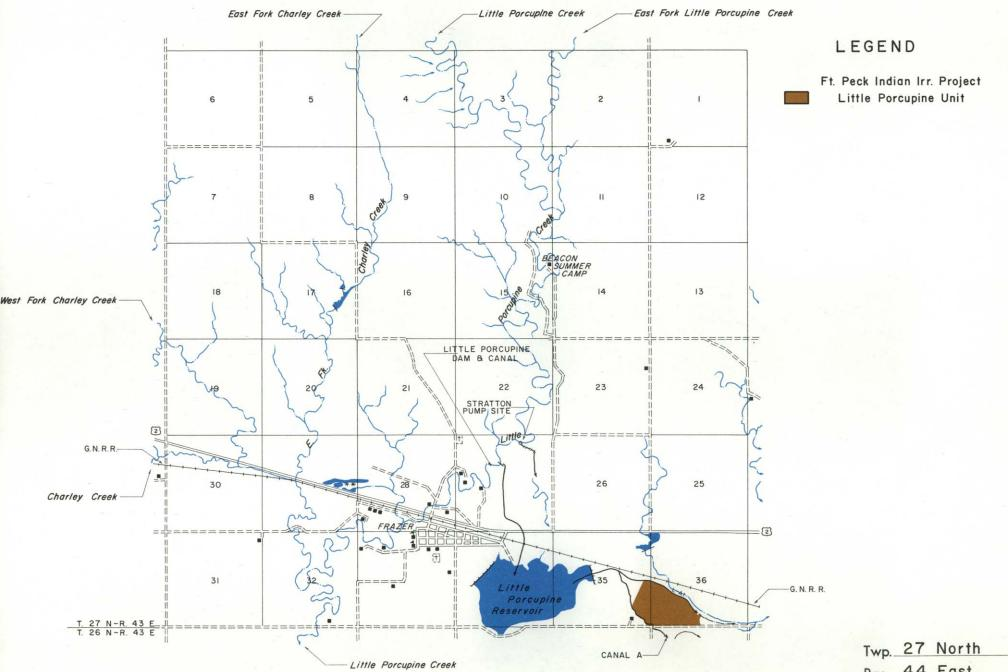












Rge. 44 East

