Guide to the System Impact Action Process



Transportation Planning and Programming Division Program and Policy Analysis Bureau 2960 Prospect - P.O. Box 201001 Helena, MT 59620-1001 August 2022

Table of Contents

Introduction	1
District Contacts	2
System Impact Action Process Flow	3
Process Steps and Submittals	4
Timeline	7
Appendix	
System Impact Action Criteria	9
Summary of Submittals	10
District Traffic Engineers	11
Definition of Terms	12
Checklists:	
Environmental Checklist for Approaches, Utilities, Maintenance (Example included)	14
Drainage / Hydraulic Report Checklist	19
Traffic Impact Study Checklist	20
Additional Systems Impact Information Checklist	21
Work Zone Safety and Mobility - Significant Project Checklist	22

Working Together to Preserve Montana's Transportation System



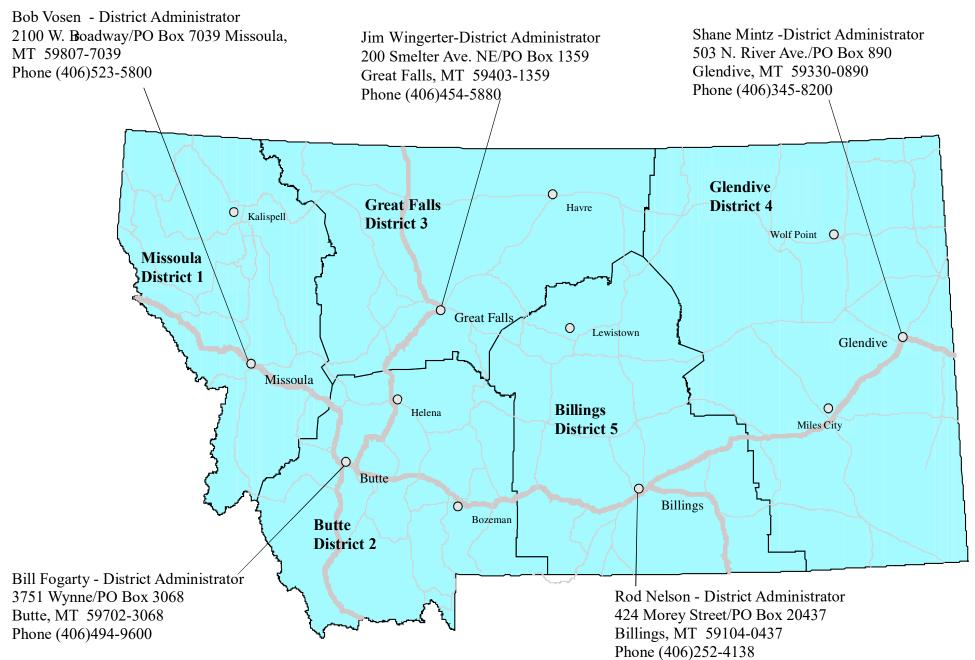
The System Impact Action process is a coordinated review of projects initiated outside of MDT that may substantially and permanently impact the transportation system. The goals of this process include:

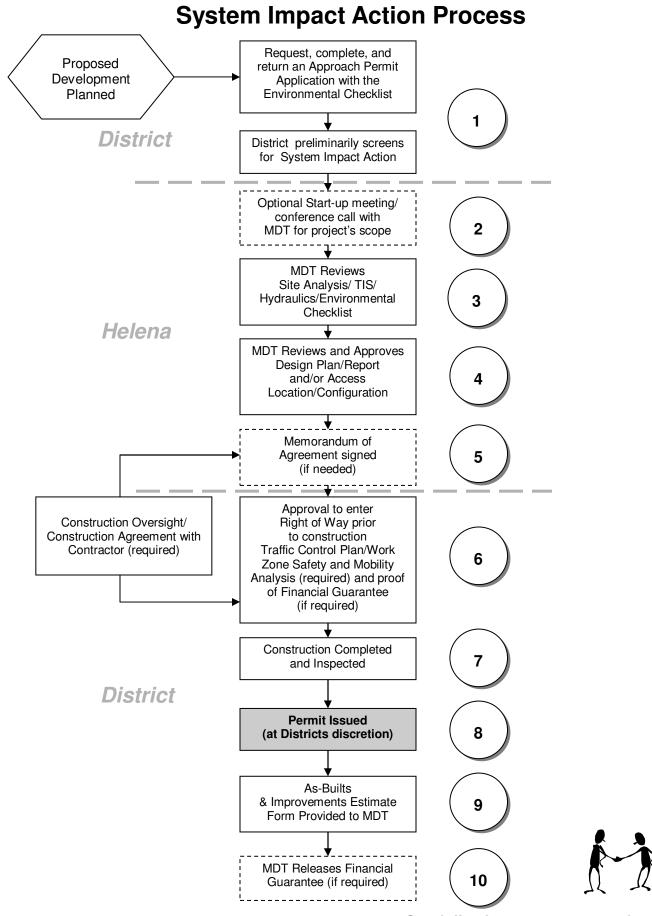
- Provide an avenue for private developers to request access to and from the state highway system.
- Facilitate a timely review of the developer's request amongst a varied group of MDT technical offices.
- Identify reasonable accommodation of the developer's project needs.
- Preserve the safety, operational efficiency and integrity of Montana's transportation system.
- Protect taxpayer investments by recovering costs from developers for their project's impacts to the transportation system.
- Ensure MDT permitting does not precede an environmental process (NEPA/ MEPA).

Coordinated through the Policy, Program & Performance Analysis Bureau 2960 Prospect Avenue / PO Box 201001 Helena, MT 59620-1001

LeRoy Wosoba, Policy Analysis Manager, (406) 444-9233 Kira Axline (406) 444-9249 Brittany Cotton (406) 444-6126 Jean Riley, PE (406) 444-9456 Mike Tierney (406) 444-9416 Lonnie Von Oesen (406) 444-9342

District and Area Offices

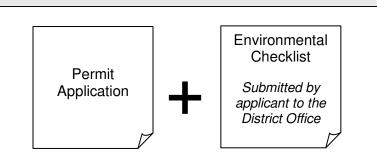




See following process steps for definition and submittal requirements

System Impact Action Process Steps

Developer submits an approach, encroachment, or utility permit application with Environmental Checklist to MDT-District Office.



The optional Start-up meeting with MDT is to scope new projects with the developer(s) and/or their consultants. This meeting is to determine the detail needed for system impact assessment, whether it is a high-level site analysis or an in-depth Traffic Impact Study. If you have worked with MDT on prior projects, you may opt to go directly to activity three.

MDT reviews the Site Analysis, Right-of-Way, Hydraulics, Environmental & Traffic Impact Study and identifies conditions for concurrence with the development's identified needs and the associated impacts and mitigation measures to be addressed.

The time required to review and approve the Study is directly related to the quality of the analysis and recommendations. If the study is sub-standard the Developer/Consultant must correct the document and resubmit.



Online Driveway Approach and Encroachment Permit Application:

https://app.mdt.mt.gov/mntencr/

1.

2.

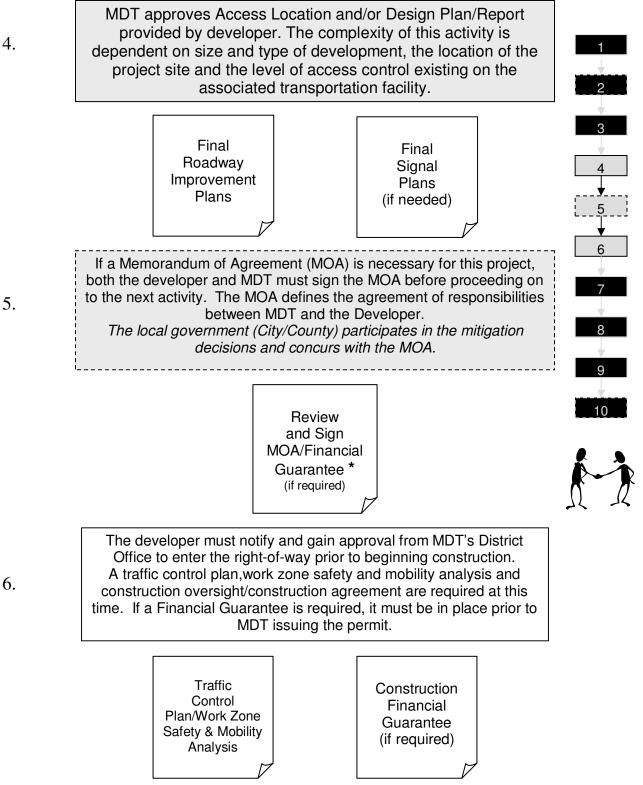
3.

Utility Occupancy and Location Agreement

https://www.mdt.mt.gov/upas/

Environmental Checklist: https://www.mdt.mt.gov/other/webdata/external/planning/forms/MDT-ENV-006-ENVIRONMENTAL_CHECKLIST.PDF

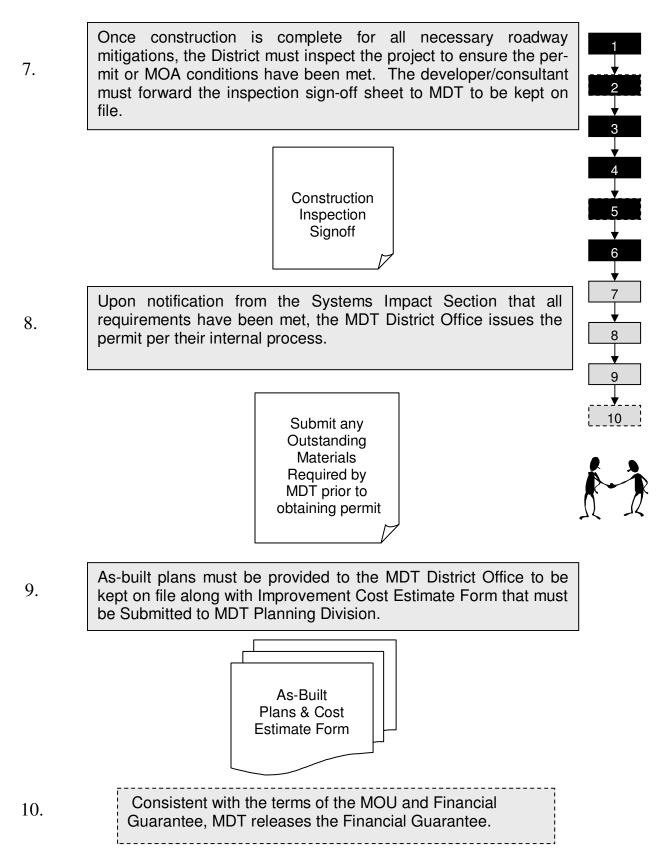
System Impact Action Process Steps



* The Financial Guarantee is based on an estimate submitted by the developer and approved by MDT. To create the estimate, please use the Cost Estimate Spreadsheet or the Preliminary Estimating Tool and the Average Prices Catalog.

Cost Estimate Spreadsheet & Preliminary Estimating Tool: http://www.mdt.mt.gov/business/contracting/cost.shtml

System Impact Action Process Steps (continued)



6

Timeline for System Impact Action Process

(may be longer/shorter depending on the nature of the development)

Step Item 1 1 Project Identified as a System Impact Action 1 2 Study Scope Meeting or Conversation with Developer N		
	Project Dependent	2 3 4 5 6 7 8 9 10 11 12 13 14 15 16 17 19 Construction Permitting
2 Complete Traffic Impact Study or Site Analysis		
2 Clear Other Agencies		
2 Address Drainage/Hydraulics		
2 Address R/W and Utilities		
3 MDT Reviews and Comments		*** Per resubmittal
3 Negotiate Mitigations		as needed
3 Draft MOA		
4 Develop Preliminary Design Plans		
4 Review Preliminary Design Plans		
4 Plan-in-Hand Meeting		
4 MDT Concurs with Design		
5 Finalize MOA		
6 Traffic Control PlantApproval to Enter ROWIWork Zone Safety		
6 Construction Oversight/Construction Agreement with Contractor		
7 Construction and Inspection		
8 Issue Permit		
9 Provide As-Builts to MDT		
MDT Actions		
Developer/Consultant Actions		
Combined Actions		
Project Specific		
Review time dependent upon the quality of submittal	*	

Appendix

System Impact Action Criteria

New developments requiring off site improvements will be considered a System Impact Action. The Transportation Planning Division coordinates the review process. The following is a guideline for developments, which may require off site improvements and generally follow the System Impact Action Process.

Type of Land-use Development	Example
Commercial	Single Outlet Retail Multi-Unit Retail Development Regional Shopping Center High turn over sit down restaurant Motel Convention Center or Arena
Residential	Single family, Multi Family, etc. (total dwellings may come in multiple phases)
Industrial	Heavy Industrial (generating C-70 or C-50 trucks)
Institutions	Schools adjacent to a State Highway
Offices	General Office Building
Multiple Developments	Commercial/Residential; Light Industrial/Commercial; etc.

1. Developments generating 150 trips per hour * :

* Trips per peak hour where the vehicular trip is defined as a one-way journey of a motorized vehicle

2. Developments accessing an Access Control Facility :

New Access	New Development
Existing Access	Change in property use: Change in zoning Construction of new buildings Increase in floor space of existing building Division or consolidation of property boundaries Change in the character of the traffic using the approach; or Change in internal circulation design Re-establishment of a property's use, that had been unused for two years

3. Other proposals/developments transmitted to Transportation Planning for initial evaluation:

- New access roadway request has the potential to open up existing undeveloped land and would be dedicated public right of way.
- Operational/safety issues that may require engineering solutions such as turn lanes or signals. Includes at-grade or above grade railroad crossing.
- The access would serve a mine greater than 5 acres
- In cases not meeting the System Impact Criteria, the district must confirm that other state and/or federal permits and environmental analysis are completed. MDT will not issue permits in advance of other permitting.

If it is determined an engineering solution is not needed and environmental issues do not exist, the development will NOT continue through the Systems Impact Action Process. Review/coordination reverts to the appropriate District. At anytime the District has uncertainties regarding any project; they may contact the Transportation Planning Division to determine if the project should go through this coordinated review process.

Summary of Submittals Commonly Required for System Impact Action

Process Flow Step	Submittal	Point of Contact	Comments
7	Permit Application		Forwards to Headquarters if a System Impact Action
_	Physical Environment Checklist		Completes and forwards to Headquarters
	Traffic Impact Study		Determined in initial planning meeting or staff review
	Signal Warrant Analysis		as needed
	Preliminary Roadway Improvement Plans		Must depict location and design
ო	Preliminary Signal Plans		as needed
	Drainage Report		as needed
	Geologic Analysis		as needed
	Design Exception Request	MDT Headquarters - Transportation Planning	as needed
	Other Agency Approvals		as needed - Confirmed prior to granting permit
~	Final Roadway Improvement Plans		All MDT Pre. Plan Comments Addressed
4	Final Signal Plans		as needed
5	Review Memorandum of Agreement & Respond		as needed
	Construction Oversight/Construction Agreement		required
9	Financial Guarantee for Construction		as needed
	Traffic Control Plan/Work Zone Safety & Mobility		project specific
8	Construction Inspection Sign-Off	MDT District Office	as needed
6	As-Built Plans		MDT keeps these on file
	Other items may be required	MDT Headquarters - Transportation Planning	project specific
		Addresses and telephone numb	Addresses and telephone numbers may be found on the introduction and district pages

District Points of Contact

Billings District 424 Morey Street/PO Box 20437, Billings Mt, 59104-0437

Rod Nelson, District Administrator (406) 657-0229

Zach Kirkemo, Traffic Engineer (406) 657-0240

Tom Tilzey, Maintenance Chief (406) 657-0217

Andrew Harmon, Utility Agent (406) 657-0239

Lewiston Area

Bud Pederson, Maintenance Chief (406) 538-1310

Butte District 3751 Wynne/PO Box 3068, Butte Mt, 59702-3068

Bill Fogarty, District Administrator (406) 494-9635

Kristina Kilts, Traffic Engineer (406) 697-0735

Jim Pesanti, Maintenance Chief (406) 494-9628

Denis Casey, Utility Agent (406) 494-9619

Bozeman Area

Kyle DeMars, Maintenance Chief (406) 556-4704

Great Falls 200 Smelter Ave NE/PO Box 1359, Great Falls Mt, 59403-1359

Jim Wingerter, District Administration	Zach Moeller, Traffic Engineer
(406) 454-5887	(406) 455-8327

Harry Barnett, Maintenance Chief (406) 454-5889

Brenden Scott, Utility Agent (406) 454-5902

Havre Area

Jody Bachini, Maintenance Chief (406) 262-5505

Glendive District 503 North River Avenue/PO Box 890, Glendive Mt, 59330-0890

Shane Mintz, District Administrator (406) 345-8212

Keith Bithell, Traffic Engineer (406) 345-8215

Mike Skillestad, Maintenance Chief (406) 345-8253

Zach Miles, Utility Agent (406) 345-8227

Wolf Point Area

Carson Buffington, Maintenance Chief (406) 653-6709

Missoula District 2100 West Broadway/PO Box 7039, Missoula Mt, 59807-7039

Bob Vosen, District Administrator (406) 523-5802

Glen Cameron, Traffic Engineer (406) 523-5869

Steve Felix, Maintenance Chief (406) 523-5803

Gregg Wood, Utility Agent (406) 523-5865

Kalispell Area

Justun Juelfs, Maintenance Chief (406) 751-2010

Rebecca Franke, Traffic Engineer (406) 751-0239

Definition of Terms



The following definitions are for clarification of terminology used in this handout:

Access Control—(Control of Access) means "the condition in which the right of owners or occupants of abutting land or other persons to access, light, air, or view in connection with a highway is fully or partially controlled by public authority" [MCA 60-1-103 (6)].

As Built Drawings – The contract drawings which show the actual location, character and dimensions of the completed work, including layouts, profiles, cross sections and other details.

Capacity – The maximum hourly rate at which vehicles can reasonably be expected to traverse a point or uniform section of a lane or roadway during a given time period under prevailing roadway, traffic and control conditions.

Capture Traffic – Those trips which are internal to the site plan making multiple stops within the development.

Cultural Resource – properties that are protected as historic and/or archeological resources.

Department – The Montana Department of Transportation.

Developer - The landowner or otherwise bona-fide applicant of an approach permit or development proposal.

Hydraulics/Drainage Report— A document that defines what impact the project will have on the State's highway system with respect to drainage and demonstrates that the historical peak runoff flows will not be exceeded. See the attached list for specific report and calculation requirements.

Level of Service (LOS) – A set of criteria that describes the degree to which intersections, roadway, weaving section or ramp can effectively serve peak-hour and/or daily traffic. Levels of service definitions are provided in the <u>Highway Capacity Manual</u>.

MDT – The Montana Department of Transportation.

MOA – Memorandum of Agreement.

MOU – Memorandum of Understanding.

On-Site Circulation – Vehicular network which primarily accommodates site-generated traffic within the site boundary and includes roadways, parking lots loading docks, parking garages and parking deck travel ways.



Pass-by Trips – Those trips that are diverted from traffic already on the roadway system.

Site Access Plan - A scaled drawing that explicitly illustrates the location, configuration and geometrics of all site approaches in relation to the local highway system and other approaches. The site access plan should also illustrate the supporting internal circulation to include truck access if necessary (identify design vehicle), parking and loading facilities of the development, the footprints of key building structures and any out-parcel locations, and the type and location of any required off-site improvements.

System Impact Action Process – An internal MDT process for the review and assessment of development projects that significantly and permanently impact the Sate transportation system.

Traffic Generation – The estimated number of origins from and destinations to a site resulting from the land-use activity on that site.

Traffic Impact – the effect of site traffic on highway operations and safety.

Traffic Impact Analysis – An engineering and traffic study that determines the potential traffic impacts of a proposed traffic generator. A complete analysis includes an estimation of future traffic with and without the proposed generator, analyses of the traffic impacts and recommended roadway improvements that are necessary to accommodate the additional site traffic.

Traffic Impact Mitigation – The reduction of traffic impacts on roadways and/or intersections to an acceptable level of service.

Trip Distribution – The ratio of geographical origin of vehicle trips on the surrounding roadway network intending to use the subject development.

Vehicular Trip – A single or one-way vehicular trip with its origin (i.e. out bound), destination (i.e. inbound) or both trip ends made inside the study area.

Work Zone – The area where the construction, repair, maintenance, or survey work is actually taking place. The boundaries of the work zone must be clearly identified by the posting of signs.

Work Zone Mobility – In general terms, work zone mobility is the ability to move the traveling public efficiently through and around a work zone area with minimum delay compared to a baseline travel when no work zone is present.

Work Zone Safety – Safety refers to minimizing hazards to the traveling public and highway workers in a work zone.



Montana Department of Transportation Environmental Checklist

2701 Prospect Avenue PO Box 201001 Helena, MT 59620-1001 Phone: (406) 444-7228 Fax (406) 444-7245 TTY: (406) 444-7696 www.mdt.mt.gov

			(1	For MDT Use Only \uparrow)				
Da	te	Choose typ	e of Environmental Checklist	:				
				Annlisonth				
	cation		Milesette	Applicant In	formation:		Title	
HIQ	ghway or Route:		Milepost(s):	Name:			Title	
Pn	ysical Address:		City:	Company/Utili	ty:			
Le	gal Description:		County:	Mailing Addres	SS:		Phone:	
То	wnship:	Range:	Section(s):	City:	Stat	e: Zip:	Business F	Phone:
M	ntono Environ	mantal Chack	list Holp Cuide (slick butt		Suide			
IVIC			list Help Guide (click butt		Julue			
Imr	oact Questions						Comment, I	Expl, and/or
		for Categorical E	Exclusion under MEPA and/o	or NEPA (See ARM 18.2	2.261 and 23 CF	R 771.117)		ource (Attach
(Se	e ARM 18.2.261 a	nd 23 CFR 771.1	17)					ssary.)
1	Will the proposed	action impact any	known historical or archaeolog	jical site(s)?		⊖ Yes ⊖ No		
2 Will the proposed action impact any publicly owned parkland(s), recreation area(s), wildlife or waterfowl O Yes O No refuge(s)?								
		action impact prin	ne farmlands? (If yes, attach a	completed Earmland Co	nvorsion Impact			
3	Rating Ad-1006.)	action impact prin	ne farmanus? (il yes, attacit a			· () Yes () No		
			impact on the human environm traffic patterns, changes in grad			\bigcirc Yes \bigcirc No		
		-	d any preliminary or final approv		-	⊖ Yes ⊖ No		
			cumented controversy on envir					
5	the applicant recei	ved a letter of per	tition from an environmental org	ganization?)	- p - ,			
6	Will the proposed	action require wo	rk in, across or adjacent to a lis	ted or proposed Wild or	Scenic River?	○ Yes ○ No		
7	Will the proposed	action require wo	rk in a Class I Air Shed or non	attainment area?		\bigcirc Yes \bigcirc No		
8	Will the proposed	action impact air o	quality or increase noise, even	temporarily?		\bigcirc Yes \bigcirc No		
9	a. Is the proposed	action located wi	thin an MS4 Area?			○ Yes ○ No		
			tential to affect water quality, w		r water bodies?	⊖ Yes ⊖ No		
			nit or authorization may be requested at the second s		nle project	0 Y 0 N		
10	occurs in or adjace	ent to Superfund	etroleum products likely to be er sites, known spill areas, unders	torage tanks, or abando	ned mines.)	○ Yes ○ No		
	 Are there any li the proposed action 		threatened or endangered spe	ecies, or critical habitat ir	the vicinity of	\bigcirc Yes \bigcirc No		
			ly affect listed or candidate thre	atened or endangered s	pecies, or	○ Yes ○ No		
	adversely modify o		anvironmental related normit of	r outborization?				
	If the answer is "	yes," please list tr	environmental-related permit on the specific permits or authorizat	tions.		○ Yes ○ No		
13	Is the proposed ac	tion within design	nated sage grouse habitat (https Montana Sage Grouse Habitat	s://sagegrouse.mt.gov/p	rojects). (If yes,	\bigcirc Yes \bigcirc No		
			in approximately 1 mile of an Ir	-	is required.)	⊖ Yes ⊖ No		
							0.11/2	
	b. If "Yes", will a T			and south as the second second	to biat	⊖Yes ⊖No	∩N/A	
15	will the proposed have adverse impa	action result in ind	creased traffic volumes, increas ns of transportation (rail, transit	sed wait or delays on sta or air movements)?	te highways, or	○ Yes ○ No		

MDT-ENV-006 04/17 Page 2 of 2		•	ent of Transpo ntal Checklist		2701 Prospect Avenue PO Box 201001 Helena, MT 59620-1001 Phone: (406) 444-7228 Fax (406) 444-7245 TTY: (406) 444-7696 www.mdt.mt.gov
Is the proposed action part of a project 16 easements? If "Yes", describe the ful that may be necessary for the applica	I extent of the project an			⊖ Yes ⊖ No	
17 Attach a brief description of the work	to be performed, includi	ng any subsurfa	ce work.		Description Attached
18 Attach representative photos of the s to include any structures, streams, in	ite(s) where the propose rigation canals, and/or p	ed action would b otential wetlands	e implemented. Photos are in the project area.		Photos Attached
19 Attach map(s) showing the location(s route number and approximate route	s) of the proposed action post(s).	(s); Section, Tow	vnship, Range; highway or		Maps Attached
Checklist preparer:	Title:		Signature		Date
Reviewed for completeness by.					
MDT District Representative	т	ītle			Date
Checklist Approved by:					
Environmental Services Bureau (When any of the items 1 through 16 are		ītle			Date
Transportation Planning (When any of the items 15 or 16 are chee		ītle			Date

Checklist Conditions and Required Approvals

A. The applicant is not authorized to proceed with the proposed work until the checklist has been reviewed and approved, as necessary, and any requested conditions of approval have been incorporated.

B. Complete the checklist items 1 through 16, indicating "Yes" or "No" for each item. Include comments, explanations, information sources, and a description of the magnitude/importance of potential impacts in the right hand column. Attach additional and supporting information as needed. Ensure that information required for items 17, 18, and 19, is attached. The checklist preparer, by signing, certifies the accuracy of the information provided.

C. If "Yes" is indicated on any of the items, the Applicant must explain the impacts as applicable. Appropriate mitigation measures that will be taken to avoid, minimize, and/or mitigate adverse impacts must also be described. Any proposed mitigation measures will become a condition of approval. Use attachments if necessary. If the applicant checks "No" and the District concludes there may in fact be potential impacts, the Environmental Checklist must be forwarded to Transportation Planning for review and approval.

D. If "Yes" is indicated in item 11 a. (threatened or endangered species), the Applicant should provide information naming the particular species and the expected location, distribution and habitat use in the proposed action area, i.e. within the immediate area of the proposed action; or, in the general area on occasion (seasonally passes through) but does not nest, den or occupy the area for more than a few days.

E. If the applicant checks "Yes" for any item, the approach permit, occupancy agreement or permit, along with the checklist and supporting information, including the Applicant's mitigation proposal, documentation, evaluation and/or permits must be submitted to Transportation Planning. Electronic format is preferred.

F. When the applicant checks "Yes" to any item, the Applicant cannot be authorized to proceed with the proposed work until the MDT Environmental Services Bureau and/or Transportation Planning, as appropriate, reviews the information and signs the checklist.

G. Applicant must obtain all necessary permits or authorizations from other entities with jurisdiction prior to beginning the proposed action or activity. The Applicant is solely responsible for any environmental impacts incurred as a result of the project; obtaining any necessary environmental permits, notifications, and/or clearances; and ensuring compliance with environmental laws and regulations.

MDT Environmental Checklist Help Sheet

The following information is provided as a courtesy and is intended to be used for informational purposes only. The Applicant is expected to confirm that the information is accurate and up to date. The Applicant is responsible for ensuring accurate, current information in the checklist responses and compliance with all environmental laws and regulations applicable to the proposed activity.

Where Do I Start?

The following links are provided as a starting point for potential sources of information for completing the checklist. The Applicant is encouraged to consult other information sources and/or professionals.

National Register of Historic Places: http://www.nationalregisterofhistoricplaces.com/mt/state.html

Land Ownership: https://mslservices.mt.gov/geographic_information/maps/land_ownership

Farmland Classification: <u>http://websoilsurvey.nrcs.usda.gov/app/WebSoilSurvey.aspx</u>

Wild and Scenic Rivers: http://www.rivers.gov/montana.php

Solid and Hazardous Waste: http://svc.mt.gov/deq/wmadst/

Wetlands: http://www.fws.gov/wetlands/

Threatened and Endangered Species: http://www.fws.gov/montanafieldoffice/Endangered_Species/Listed_Species.html

Montana Indian Nations: http://visitmt.com/places_to_go/indian_nations/

Blackfeet Tribal Environmental Permits: http://www.blackfeetenvironmental.com

CSKT Environmental Permits: http://nrd.csktribes.org/ep

Air Quality Nonattainment Areas: http://deq.mt.gov/Air/Standards/airnonattainment

Class I Airsheds: http://deq.mt.gov/Air/Standards/montanaairshed

Do I Need Other Permits?

Commonly required water quality related permits or authorizations are listed below. **Other permits or authorizations may be required and other laws may apply, depending on the type and the location of the proposed activity.** For more information, please refer to "A Guide to Stream Permitting in Montana" available on the Internet at <u>http://dnrc.mt.gov/licenses-and-permits/stream-permitting</u> or from your local conservation district office. (The information provided below was adapted from "A Guide to Stream Permitting in Montana")

Applicants are encouraged to plan ahead! Note that applicable permits must be secured before beginning work. Permitting application processing can take from 10 to 120 days from the time a complete application is submitted, depending upon the agency with authority and the proposed activity.

Montana Natural Streambed and Land Preservation Act (310 Permit)

Any private, nongovernmental individual or entity that proposes to work in or near a stream on public or private land must obtain a 310 permit for any activity that physically alters or modifies the bed or immediate banks of a perennially-flowing stream. For more information, contact the local conservation district, the Conservation Districts Bureau of the Department of Natural Resources and Conservation Districts at (406) 443-5711.

Montana Stream Protection Act (SPA 124 Notification)

Any agency or subdivision of federal, state, county, or city government proposing a project that may affect the bed or banks of any stream in Montana must obtain an SPA 124 for any project including the construction of new facilities or the modification, operation, and maintenance of an existing facility that may affect the natural existing shape and form of any stream or its banks or tributaries. For more information, contact the Habitat Protection Bureau of the Department of Fish, Wildlife and Parks at (406) 444-2449.

Montana Floodplain and Floodway Management Act (Floodplain Development Permit)

Anyone planning new construction within a designated 100-year floodplain must obtain a floodplain development permit. New construction includes, but is not limited to, placement of fill, roads, bridges, culverts, transmission lines, irrigation facilities, storage of equipment or materials, and excavation; new construction, placement, or replacement of manufactured homes; and new construction, additions, or substantial improvements to residential and commercial buildings. Permit applications are available from the local floodplain administrator or from the Department of Natural Resources and Conservation. For more information contact the Floodplain Management Section of the Department of Natural Resources and Conservation at (406) 444-0860.

Federal Clean Water Act (404 Permit)

Anyone proposing a project that will result in the discharge or placement of dredged or fill material into waters of the U. S. must obtain a 404 permit. "Waters of the U.S." include lakes, rivers, streams (including perennial, intermittent, and ephemeral channels), some irrigation facilities, wetlands, and other aquatic sites. Submit an application to the U.S. Army Corps of Engineers. The U.S. Environmental Protection Agency (EPA) also has regulatory review and enforcement functions under the law. For more information, contact the Army Corps of Engineers at (406) 441-1375 or <u>http://www.nwo.usace.army.mil/Missions/RegulatoryProgram/Montana.aspx.</u> MDT has copies of the current Nationwide Permit Fact Sheets available at <u>http://www.mdt.mt.gov/business/contracting/environmental/cwa.shtml.</u>

Short-term Water Quality Standard for Turbidity (318 Authorization)

Anyone initiating construction activity that will cause short term or temporary violations of state surface water quality standards for turbidity in any "State water" must obtain a 318 Authorization before beginning work. "State water" includes any body of water, irrigation system, or drainage system, either surface or underground, including wetlands, except for irrigation water where the water is used up within the irrigation system and the water is not returned to other state water. The authorization may be obtained from the Department of Environmental Quality(DEQ), or may be waived by the Department of Fish, Wildlife and Parks during its review process under the Natural Streambed and Land Preservation Act (310 Permit) or the Stream Protection Act (SPA 124Notification). For more information contact the DEQ Water Protection Bureau at (406) 444-3080 or http://deg.mt.gov/Water/WQINFO/othercert/318authorization

Storm Water Discharge General Permits

Anyone proposing construction activities (which include soil disturbing activities such as clearing, grading, excavating, stockpiling, etc.) that disturb one or more acres, or smaller sites that are part of a larger common plan of development or sale, are regulated under either EPA's NPDES stormwater program or DEQ's MPDES stormwater program. For more information contact EPA at https://www.epa.gov/npdes/stormwater-discharges-construction-activities or the DEQ Water Protection Bureau (406) 444-3080 or https://www.epa.gov/npdes/stormwater_discharges-construction-activities or the DEQ Water Protection Bureau (406) 444-3080 or https://www.epa.gov/npdes/stormwater_discharges-construction-activities or the DEQ Water Protection Bureau (406) 444-3080 or https://www.epa.gov/npdes/Stormwater_MDT has additional stormwater information available at https://www.mdt.mt.gov/pubinvolve/stormwater/.



Montana Department of Transportation Environmental Checklist

2701 Prospect Avenue PO Box 201001 Helena, MT 59620-1001 Phone: (406) 444-7228 Fax (406) 444-7245 TTY: (406) 444-7696 www.mdt.mt.gov

				´↑ For MDT Use Only ↑)		
Da	te C	choose type of	Environmental Checklis	st:		
Lo	cation			Applicant Informati	on:	
Hi	ghway or Route:		Milepost(s):	Name:		Title
Ph	ysical Address:		City:	Company/Utility:		
Le	gal Description:		County:	Mailing Address:		Phone:
То	wnship: Rang	ge:	Section(s):	City:	State: Zip:	Business Phone:
Mo	ontana Environment	al Checklist	Help Guide (click bu	tton to view) Guide		
				,		
	pact Questions					Comment, Expl, and/or Information Source (Attach
	e ARM 18.2.261 and 23		usion under MEPA and	/or NEPA (See ARM 18.2.261 and 2	23 CFR 771.117)	supporting information, as necessary.)
1	Will the proposed action	impact any kno	own historical or archaeolo	ogical site(s)?	○ Yes ● No	Reviewed NRHP website on
		1 5		recreation area(s), wildlife or waterfo		1/23/18 No publicly owned parks adjacent
2	refuge(s)?					and no R/W necessary
	Rating Ad-1006.)	impact prime ra	armiands? (If yes, attach a	a completed Farmland Conversion Ir	npact 🔿 Yes 🖲 No	see attached map
				ment that may result from relocation ade, or other types of changes?	s of OYes No	
		0		oval from the local land use authority	/? ● Yes ○ No	Bedrock County has approved Site
5	For the proposed action,	, is there docum	ented controversy on env	vironmental grounds? (For example,	has OYes ONo	Issued news release on 1/11/18,
Э	the applicant received a	letter of petition	from an environmental o	rganization?)		received 3 comments in favor during 30 day comment period
o will the proposed action require work in, across of adjacent to a listed of proposed wild of Scenic River? O res one sce						Reviewed website, no wild or scenic rivers adjacent
7 Will the proposed action require work in a Class I Air Shed or nonattainment area?						located within the Flathead Indian Reservation
8 Will the proposed action impact air quality or increase noise, even temporarily? O Yes O No						
9	a. Is the proposed actior	n located within	an MS4 Area?		○ Yes ⊙ No	
			al to affect water quality, v r authorization may be re	wetlands, streams or other water boo	dies? ⊙ Yes ⊖ No	There are wetlands located within MDT R/W at STA 22+22 & 34+56
10	Are solid or hazardous w	vastes or petrole	eum products likely to be	encountered? (For example, project	⊖ Yes ● No	Reviewed NRIS site and no
	occurs in or adjacent to	Superfund sites	, known spill areas, unde	rstorage tanks, or abandoned mines	.)	contaminated sites were found within the project area
	a. Are there any listed of the proposed action?	or candidate three	eatened or endangered sp	pecies, or critical habitat in the vicinit	y of	Reviewed County list of T&E species. Bull Trout may be presen
		on adversely af	fect listed or candidate th	reatened or endangered species, or	○ Yes ⊙ No	Impacts are anticipated to be minor. To avoid impacts, lines
	adversely modify critical	habitat?				would be bored under streams
12	Will the proposed action	require an envi	ronmental-related permit pecific permits or authoriz	or authorization?		CWA 404 Nationwide permit 12 received from DEQ on XX/XX/
. 2	If the answer is "yes," p	please list the sp	pecific permits or authoriz	ations.		XXX, Stormwater Construction Permit
13	Is the proposed action w	ithin designated	d sage grouse habitat (htt ntana Sage Grouse Habit	ps://sagegrouse.mt.gov/projects). (If at Conservation Program is required	yes, ⊖Yes ●No	
			pproximately 1 mile of an			Flathead Indian Reservation
	b. If "Yes", will a Tribal V				⊙Yes ⊖No	
			•	ased wait or delays on state highway		All work taking place outside of the
15	have adverse impacts of	n other forms of	transportation (rail, trans	ased wait or delays on state highway it or air movements)?		paved surface. MDT Traffic has reviewed the application



Page 2 of 2

Montana Department of Transportation Environmental Checklist

2701 Prospect Avenue PO Box 201001 Helena, MT 59620-1001 Phone: (406) 444-7228 Fax (406) 444-7245 TTY: (406) 444-7696 www.mdt.mt.gov

Is the proposed action part of a project that may require oth 16 easements? If "Yes", describe the full extent of the project that may be necessary for the applicant to acquire.		● Yes ∩ No	DEQ NOI/SWPPP
17 Attach a brief description of the work to be performed, incl	uding any subsurface work.	\boxtimes	Description Attached
18 Attach representative photos of the site(s) where the properties to include any structures, streams, irrigation canals, and/or		\boxtimes	Photos Attached
19 Attach map(s) showing the location(s) of the proposed act route number and approximate route post(s).	ion(s); Section, Township, Range; highway or	\boxtimes	Maps Attached
Checklist preparer: Title:	Signature		Date
MDT District Representative Checklist Approved by:	Title		Date
Environmental Services Bureau (When any of the items 1 through 16 are checked "Yes")	Title		Date
Transportation Planning (When any of the items 15 or 16 are checked "Yes")	Title		Date

Checklist Conditions and Required Approvals

A. The applicant is not authorized to proceed with the proposed work until the checklist has been reviewed and approved, as necessary, and any requested conditions of approval have been incorporated.

B. Complete the checklist items 1 through 16, indicating "Yes" or "No" for each item. Include comments, explanations, information sources, and a description of the magnitude/importance of potential impacts in the right hand column. Attach additional and supporting information as needed. Ensure that information required for items 17, 18, and 19, is attached. The checklist preparer, by signing, certifies the accuracy of the information provided.

C. If "Yes" is indicated on any of the items, the Applicant must explain the impacts as applicable. Appropriate mitigation measures that will be taken to avoid, minimize, and/or mitigate adverse impacts must also be described. Any proposed mitigation measures will become a condition of approval. Use attachments if necessary. If the applicant checks "No" and the District concludes there may in fact be potential impacts, the Environmental Checklist must be forwarded to Transportation Planning for review and approval.

D. If "Yes" is indicated in item 11 a. (threatened or endangered species), the Applicant should provide information naming the particular species and the expected location, distribution and habitat use in the proposed action area, i.e. within the immediate area of the proposed action; or, in the general area on occasion (seasonally passes through) but does not nest, den or occupy the area for more than a few days.

E. If the applicant checks "Yes" for any item, the approach permit, occupancy agreement or permit, along with the checklist and supporting information, including the Applicant's mitigation proposal, documentation, evaluation and/or permits must be submitted to Transportation Planning. Electronic format is preferred.

F. When the applicant checks "Yes" to any item, the Applicant cannot be authorized to proceed with the proposed work until the MDT Environmental Services Bureau and/or Transportation Planning, as appropriate, reviews the information and signs the checklist.

G. Applicant must obtain all necessary permits or authorizations from other entities with jurisdiction prior to beginning the proposed action or activity. The Applicant is solely responsible for any environmental impacts incurred as a result of the project; obtaining any necessary environmental permits, notifications, and/or clearances; and ensuring compliance with environmental laws and regulations.

Montana Department of Transportation Drainage / Hydraulic Report Checklist

For MDT to properly evaluate this proposal, a hydraulic report will need to be submitted to document the proposed design and residual effects the project will have on the highway system with respect to drainage. The hydraulic report will need to be stamped by a professional engineer and include the following items:

Report Item	Details	\checkmark
Project Description (Location)	City / County, State highway route, mile marker / local streets	
	Area	
	Ground cover	
	Historic drainage patterns	
Drenerty Description	Streams	
Property Description	Drainage-ways	
	Ditches	
	Irrigation facilities	
	Culverts	
	Land use	
	Ground cover	
Project Description and the	Drainage patterns	
Proposed Drainage Concept	Compliance with historical offsite runoff restrictions	
including the following:	Detention storage	
Ν	Outlet design	
	Maintenance	
	Topography	
	Existing and proposed drainage facilities	
Drainaga Man including	Delineated drainage basins	
Drainage Map including:	Flow patterns	
	Highway right of way	
	Facilities	
Runoff Calculations	For historical and proposed peak flow rates for the 2-year event using the time of concentration to determine the intensity	
	For historical and proposed peak flow rates for the 100-year event using the time of concentration to determine the intensity	
Detention Storage	Volume calculations required to limit the develop peak flows to the historic peak flow for the 2-year event. Or retention storage volume calculations required to contain the 2 year 24 hour event.	
Outlet Structure Design	Including orifice calculations to control the 2-year event	
Emergency Overflow	Design to pass the 100-year event	
Calculations	Demonstrate that the developed peak flows do not exceed the historical peak flows during the 2-year event. Additionally, the 100-year event should be analyzed to determine how the water will pass through the system and what impact it will have on roadway overtopping, flooding structures, etc.	

Available on request from MDT: A spreadsheet has been prepared to facilitate runoff calculations. The MDT-Rational Spreadsheet may be used to perform runoff calculations using the Rational Method.

Montana Department of Transportation Traffic Impact Study Checklist

Project Description Development (scaled) Site Plan (Must include MDT project stationing) Development (scaled) Plans should include a "best estimate" of future development Development Phasing and Timing Multiple Stages (?) Existing Traffic Volumes (Base) Current Daily and Hourly Volumes Existing Traffic Conditions Lane Configuration (Adjacent Roadways & Intersections) Traffic Control devices Traffic Control devices Traffic Control devices Traffic Control devices Projected Traffic Trip Generation per ITE AM / PM peaks ADT (others as needed) Pass-By and Capture Traffic Trip Distribution Approach and Roadway Assignment Full development (Projected base + site traffic) Existing (base non-site traffic) Traffic Analysis Traffic Operation - Access Design Traffic Operation - Access Considerations Traffic Operation - Access Considerations Truck Access Approach - delivery vehicles use (Identify) Truning Movements - sufficient radius of turn Accommodate Site Access Improvement Analysis Recit Access Accommodate Site Access Traffic Considerations Rail, Bus and Bicycle (Site Dependent) Accommodate Site Access Improve	Report Item	Details	√	
Site Plan w/ Neighboring area (scaled) (Must include MDT project stationing) w/ Neighboring area (scaled) Development Phasing and Timing Multiple Stages (?) Existing Traffic Volumes (Base) Current Daily and Hourly Volumes Existing Traffic Conditions Lane Configuration (Adjacent Roadways & Intersections) Traffic Conditions Traffic Control devices Traffic Conditions Traffic Control devices Projected Traffic Trip Generation per ITE AM / PM peaks ADT (others as needed) Pass-By and Capture Traffic Projected Traffic Trip Distribution Approach and Roadway Assignment Full development (Projected base + site traffic) Full development (Existing + site traffic) Full development (Existing + site traffic) Traffic Operation - Access Considerations Traffic Operation - Access Design Traffic Operation - Access Considerations Pedestrian Access Considerations Truck Access Approach - delivery vehicles use (Identify) Turning Movements - sufficient radius of turn Accommodate Site Access Improvement Analysis Rail, Bus and Bicycle (Site Dependent) Accommodate Site Access Accommodate Site Access Improvement Analysis Accommodat	Project Description			
(Must include MDT project stationing) Windightoring area (scaled) Plans should include a "best estimate" of future development Development Phasing and Timing Multiple Stages (?) Existing Traffic Volumes (Base) Current Daily and Hourly Volumes Existing Traffic Conditions Traffic Control devices Traffic Conditions Traffic Control devices Projected Traffic Trip Generation per ITE AM / PM peaks ADT (others as needed) Pass-By and Capture Traffic Projected Traffic Trip Distribution Approach and Roadway Assignment Full development (Projected base + site traffic) Fraffic Analysis Capacity Analysis and LOS Existing (base non-site traffic) Full development (Existing + site traffic) Traffic Analysis Traffic Operation - Access Design Traffic Operation - Lane Assignment Site Circulation and Parking (Impact on accessibility) Pedestrian Access Considerations Paproach - delivery vehicles use (Identify) Truck Access Approach - delivery vehicles use (Identify) Truck Access Approach - delivery vehicles use (Identify) Truck Access Rail, Bus and Bicycle (Site Dependent) Accommodate Adjacent Roadway and Intersection Function Alternatives		Development (scaled)		
Plans should include a "best estimate" of future development Development Phasing and Timing Multiple Stages (?) Existing Traffic Volumes (Base) Current Daily and Hourly Volumes Recent Intersection Turning Movements Intersection Turning Movements Existing Traffic Conditions Traffic Control devices Traffic Conditions Traffic Control devices Projected Traffic Trip Generation per ITE AM / PM peaks ADT (others as needed) Pass-By and Capture Traffic Projected Traffic Trip Distribution Approach and Roadway Assignment Full development (Projected base + site traffic) Full development (Projected base + site traffic) Full development (Existing + site traffic) Traffic Operation - Access Design Traffic Operation - Access Design Traffic Operation - Lane Assignment Site Circulation and Parking (Impact on accessibility) Pedestrian Access Considerations Approach - delivery vehicles use (Identify) Turning Movements - sufficient radius of turn Conclusions and Recommendations Malting Moreal - Adjacent Roadway and Intersection Function Accommodate Site Access Appendices Accommodate Site Access Accommodate Adjacent Roadway and Intersection Function <td></td> <td>w/ Neighboring area (scaled)</td> <td></td>		w/ Neighboring area (scaled)		
Existing Traffic Volumes (Base) Current Daily and Hourly Volumes Recent Intersection Turning Movements Intersections Existing Traffic Conditions Traffic Control devices Transit Service Intersection Projected Traffic Projected Traffic Trip Generation per ITE AM / PM peaks ADT (others as needed) Pass-By and Capture Traffic Projected Traffic Trip Distribution Approach and Roadway Assignment Full development (Projected base + site traffic) Capacity Analysis and LOS Existing (base non-site traffic) Full development (Existing + site traffic) Traffic Operation - Access Design Traffic Operation - Lane Assignment Site Circulation and Parking (Impact on accessibility) Pedestrian Access Approach - delivery vehicles use (Identify) Truck Access Turning Movements - sufficient radius of turn Other Transit Considerations Rail, Bus and Bicycle (Site Dependent) Accommodate Site Access Accommodate Adjacent Roadway and Intersection Function Improvement Analysis Including Mitigations Developer Commits to Appendices Traffic Counts	(Plans should include a "best estimate" of future development		
Existing Traffic Volumes (Base) Recent Intersection Turning Movements Existing Traffic Conditions Lane Configuration (Adjacent Roadways & Intersections) Traffic Control devices Traffic Control devices Transit Service Level of Access Control Level of Access Control M/ PM peaks ADT (others as needed) Projected Traffic Trip Generation per ITE AM / PM peaks ADT (others as needed) Pass-By and Capture Traffic Trip Distribution Approach and Roadway Assignment Full development (Projected base + site traffic) Capacity Analysis and LOS Existing (base non-site traffic) Full development (Existing + site traffic) Traffic Operation - Access Design Traffic Operation - Access Design Traffic Operation - Access Considerations Approach - delivery vehicles use (Identify) Truck Access Approach - delivery vehicles use (Identify) Turning Movements - sufficient radius of turn Conclusions and Recommendations Rail, Bus and Bicycle (Site Dependent) Accommodate Site Access Appendices Including Mitigations Developer Commits to	Development Phasing and Timing			
Hecent Intersection Turning Movements Existing Traffic Conditions Lane Configuration (Adjacent Roadways & Intersections) Traffic Control devices Transit Service Level of Access Control Improvements Projected Traffic Trip Generation per ITE AM / PM peaks ADT (others as needed) Pass-By and Capture Traffic Projected Traffic Trip Distribution Approach and Roadway Assignment Eule development (Projected base + site traffic) Full development (Projected base + site traffic) Existing (base non-site traffic) Traffic Analysis Traffic Operation - Access Design Traffic Operation - Lane Assignment Site Circulation and Parking (Impact on accessibility) Pedestrian Access Considerations Approach - delivery vehicles use (Identify) Truck Access Turning Movements - sufficient radius of turn Other Transit Considerations Rail, Bus and Bicycle (Site Dependent) Accommodate Site Access Accommodate Adjacent Roadway and Intersection Function Alternatives Conclusions and Recommendations Including Mitigations Developer Commits to Appendices Traffic Counts Traffic Counts <td>Existing Traffic Volumos (Baso)</td> <td>Current Daily and Hourly Volumes</td> <td></td>	Existing Traffic Volumos (Baso)	Current Daily and Hourly Volumes		
Existing Traffic Conditions Traffic Control devices Transit Service Itevel of Access Control Level of Access Control Itevel of Access Control Projected Traffic Trip Generation per ITE AM / PM peaks ADT (others as needed) Pass-By and Capture Traffic Projected Traffic Trip Distribution Approach and Roadway Assignment Full development (Projected base + site traffic) Capacity Analysis and LOS Existing (base non-site traffic) Full development (Existing + site traffic) Full development (Existing + site traffic) Traffic Operation - Lane Assignment Site Circulation and Parking (Impact on accessibility) Pedestrian Access Considerations Approach - delivery vehicles use (Identify) Truning Movements - sufficient radius of turn Improvement Analysis Accommodate Site Access Accommodate Site Access Improvement Analysis Accommodate Adjacent Roadway and Intersection Function Alternatives Conclusions and Recommendations Conclusions and Recommendations Including Mitigations Developer Commits to Traffic Counts Capacity Analyses Worksheets Traffic Counts Capacity Analyses Worksheets	Existing frame volumes (base)	Recent Intersection Turning Movements		
Existing Traffic Conditions Transit Service Image: Transit Service Image: Transit Service Level of Access Control Image: Transit Service Projected Traffic Trip Generation per ITE Projected Traffic Pass-By and Capture Traffic Trip Distribution Pass-By and Capture Traffic Approach and Roadway Assignment Image: Traffic Operation and Roadway Assignment Full development (Projected base + site traffic) Image: Traffic Operation - Access Design Traffic Analysis Traffic Operation - Access Design Traffic Operation - Lane Assignment Site Circulation and Parking (Impact on accessibility) Pedestrian Access Considerations Image: Turning Movements - sufficient radius of turn Other Transit Considerations Rail, Bus and Bicycle (Site Dependent) Improvement Analysis Accommodate Site Access Improvement Analysis Accommodate Adjacent Roadway and Intersection Function Atternatives Conclusions and Recommendations Including Mitigations Developer Commits to Appendices Traffic Counts Capacity Analyses Worksheets Traffic Counts		Lane Configuration (Adjacent Roadways & Intersections)		
Transit Service Level of Access Control Projected Traffic Trip Generation per ITE AM / PM peaks ADT (others as needed) Pass-By and Capture Traffic Trip Distribution Approach and Roadway Assignment Full development (Projected base + site traffic) Capacity Analysis and LOS Existing (base non-site traffic) Full development (Existing + site traffic) Traffic Analysis Traffic Operation - Access Design Traffic Operation - Lane Assignment Site Circulation and Parking (Impact on accessibility) Pedestrian Access Considerations Approach - delivery vehicles use (Identify) Truning Movements - sufficient radius of turn Commodate Site Access Improvement Analysis Accommodate Site Access Accommodate Adjacent Roadway and Intersection Function Alternatives Conclusions and Recommendations Including Mitigations Developer Commits to Appendices Traffic Counts Capacity Analyses Worksheets Traffic Control Needs Studies Traffic Counts	Eviating Troffic Conditions	Traffic Control devices		
Projected Traffic Trip Generation per ITE AM / PM peaks ADT (others as needed) Pass-By and Capture Traffic Trip Distribution Approach and Roadway Assignment Full development (Projected base + site traffic) Capacity Analysis and LOS Existing (base non-site traffic) Full development (Existing + site traffic) Traffic Analysis Traffic Operation - Access Design Truck Access Traffic Operation - Lane Assignment Site Circulation and Parking (Impact on accessibility) Pedestrian Access Considerations Truck Access Approach - delivery vehicles use (Identify) Turning Movements - sufficient radius of turn Other Transit Considerations Rail, Bus and Bicycle (Site Dependent) Accommodate Site Access Improvement Analysis Accommodate Site Access Accommodate Adjacent Roadway and Intersection Function Alternatives Conclusions and Recommendations Including Mitigations Developer Commits to Traffic Counts Traffic Counts Appendices Traffic Control Needs Studies		Transit Service		
Projected Traffic AM / PM peaks ADT (others as needed) Pass-By and Capture Traffic Projected Traffic Trip Distribution Approach and Roadway Assignment Improvement Full development (Projected base + site traffic) Capacity Analysis and LOS Improvement Improvement Traffic Analysis Full development (Existing + site traffic) Improvement Improvement Traffic Analysis Traffic Operation - Access Design Improvement Improvement Truck Access Approach - delivery vehicles use (Identify) Improvements - sufficient radius of turn Improvement Analysis Improvement Analysis Rail, Bus and Bicycle (Site Dependent) Accommodate Site Access Improvement Analysis Including Mitigations Developer Commits to Appendices Including Mitigations Developer Commits to Improvements to Improvements to Improvements to		Level of Access Control		
Projected Traffic Pass-By and Capture Traffic Trip Distribution Approach and Roadway Assignment Full development (Projected base + site traffic) Capacity Analysis and LOS Existing (base non-site traffic) Existing (base non-site traffic) Traffic Analysis Traffic Operation - Access Design Traffic Operation - Access Design Traffic Operation - Lane Assignment Site Circulation and Parking (Impact on accessibility) Pedestrian Access Considerations Truck Access Approach - delivery vehicles use (Identify) Turning Movements - sufficient radius of turn Other Transit Considerations Rail, Bus and Bicycle (Site Dependent) Accommodate Site Access Conclusions and Recommendations Including Mitigations Developer Commits to Appendices Traffic Control Needs Studies		Trip Generation per ITE		
Projected Traffic Trip Distribution Approach and Roadway Assignment Improvement (Projected base + site traffic) Full development (Projected base + site traffic) Improvement (Projected base + site traffic) Traffic Analysis Capacity Analysis and LOS Existing (base non-site traffic) Improvement (Existing + site traffic) Traffic Analysis Traffic Operation - Access Design Traffic Operation - Lane Assignment Improvement Site Circulation and Parking (Impact on accessibility) Pedestrian Access Considerations Projected Access Approach - delivery vehicles use (Identify) Truck Access Approach - delivery vehicles use (Identify) Turning Movements - sufficient radius of turn Improvement Analysis Accommodate Site Access Improvement Analysis Accommodate Adjacent Roadway and Intersection Function Atternatives Conclusions and Recommendations Including Mitigations Developer Commits to Appendices Traffic Counts Capacity Analyses Worksheets Appendices Traffic Countol Needs Studies Traffic Countol Needs Studies		AM / PM peaks ADT (others as needed)		
Imp Distribution Approach and Roadway Assignment Full development (Projected base + site traffic) Capacity Analysis and LOS Existing (base non-site traffic) Existing (base non-site traffic) Full development (Existing + site traffic) Full development (Existing + site traffic) Traffic Operation - Access Design Traffic Operation - Access Design Traffic Operation - Lane Assignment Site Circulation and Parking (Impact on accessibility) Pedestrian Access Considerations Approach - delivery vehicles use (Identify) Truck Access Approach - delivery vehicles use (Identify) Turning Movements - sufficient radius of turn Accommodate Site Access Improvement Analysis Accommodate Site Access Conclusions and Recommendations Including Mitigations Developer Commits to Appendices Traffic Control Needs Studies	Ducia stard Tucffia	Pass-By and Capture Traffic		
Full development (Projected base + site traffic) Full development (Projected base + site traffic) Capacity Analysis and LOS Existing (base non-site traffic) Full development (Existing + site traffic) Traffic Analysis Traffic Operation - Access Design Traffic Operation - Access Design Traffic Operation - Lane Assignment Site Circulation and Parking (Impact on accessibility) Pedestrian Access Considerations Approach - delivery vehicles use (Identify) Truck Access Mail, Bus and Bicycle (Site Dependent) Accommodate Site Access Improvement Analysis Accommodate Adjacent Roadway and Intersection Function Alternatives Conclusions and Recommendations Including Mitigations Developer Commits to Traffic Counts Appendices	Projected Traffic	Trip Distribution		
Appendices Capacity Analysis and LOS Existing (base non-site traffic) Existing (base non-site traffic) Full development (Existing + site traffic) Traffic Operation - Access Design Traffic Operation - Lane Assignment Site Circulation and Parking (Impact on accessibility) Pedestrian Access Considerations Approach - delivery vehicles use (Identify) Turning Movements - sufficient radius of turn Coher Transit Considerations Improvement Analysis Accommodate Site Access Accommodate Adjacent Roadway and Intersection Function Alternatives Conclusions and Recommendations Including Mitigations Developer Commits to Appendices Traffic Counts Capacity Analyses Worksheets Traffic Counto Needs Studies		Approach and Roadway Assignment		
Traffic Analysis Existing (base non-site traffic) Traffic Analysis Full development (Existing + site traffic) Traffic Operation - Access Design Traffic Operation - Access Design Traffic Operation - Lane Assignment Site Circulation and Parking (Impact on accessibility) Pedestrian Access Considerations Approach - delivery vehicles use (Identify) Truck Access Approach - delivery vehicles use (Identify) Other Transit Considerations Rail, Bus and Bicycle (Site Dependent) Accommodate Site Access Accommodate Site Access Improvement Analysis Accommodate Adjacent Roadway and Intersection Function Alternatives Including Mitigations Developer Commits to Conclusions and Recommendations Including Mitigations Developer Commits to Appendices Traffic Counts Capacity Analyses Worksheets Traffic Control Needs Studies		Full development (Projected base + site traffic)		
Full development (Existing + site traffic) Traffic Analysis Full development (Existing + site traffic) Traffic Operation - Access Design Traffic Operation - Lane Assignment Site Circulation and Parking (Impact on accessibility) Pedestrian Access Considerations Approach - delivery vehicles use (Identify) Turning Movements - sufficient radius of turn Other Transit Considerations Rail, Bus and Bicycle (Site Dependent) Accommodate Site Access Improvement Analysis Accommodate Adjacent Roadway and Intersection Function Alternatives Conclusions and Recommendations Including Mitigations Developer Commits to Traffic Counts Capacity Analyses Worksheets Traffic Control Needs Studies		Capacity Analysis and LOS		
Traffic Analysis Traffic Operation - Access Design Traffic Operation - Lane Assignment Site Circulation and Parking (Impact on accessibility) Pedestrian Access Considerations Pedestrian Access Considerations Truck Access Approach - delivery vehicles use (Identify) Turning Movements - sufficient radius of turn Other Transit Considerations Rail, Bus and Bicycle (Site Dependent) Accommodate Site Access Improvement Analysis Accommodate Adjacent Roadway and Intersection Function Alternatives Including Mitigations Developer Commits to Conclusions and Recommendations Including Mitigations Developer Commits to Appendices Traffic Counts Traffic Control Needs Studies Traffic Control Needs Studies		Existing (base non-site traffic)		
Traffic Operation - Lane Assignment Image: Construction of the system of the syste		Full development (Existing + site traffic)		
Site Circulation and Parking (Impact on accessibility) Pedestrian Access Considerations Truck Access Approach - delivery vehicles use (Identify) Turning Movements - sufficient radius of turn Other Transit Considerations Rail, Bus and Bicycle (Site Dependent) Accommodate Site Access Improvement Analysis Accommodate Adjacent Roadway and Intersection Function Alternatives Conclusions and Recommendations Including Mitigations Developer Commits to Traffic Counts Capacity Analyses Worksheets Traffic Control Needs Studies	Traffic Analysis	Traffic Operation - Access Design		
Pedestrian Access Considerations Truck Access Approach - delivery vehicles use (Identify) Turning Movements - sufficient radius of turn Other Transit Considerations Rail, Bus and Bicycle (Site Dependent) Accommodate Site Access Improvement Analysis Accommodate Adjacent Roadway and Intersection Function Alternatives Conclusions and Recommendations Including Mitigations Developer Commits to Traffic Counts Capacity Analyses Worksheets Traffic Control Needs Studies		Traffic Operation - Lane Assignment		
Truck Access Approach - delivery vehicles use (Identify) Turning Movements - sufficient radius of turn Improvement analysis Other Transit Considerations Rail, Bus and Bicycle (Site Dependent) Improvement Analysis Accommodate Site Access Accommodate Adjacent Roadway and Intersection Function Alternatives Conclusions and Recommendations Including Mitigations Developer Commits to Appendices Traffic Counts Capacity Analyses Worksheets Traffic Control Needs Studies		Site Circulation and Parking (Impact on accessibility)		
Truck Access Turning Movements - sufficient radius of turn Other Transit Considerations Rail, Bus and Bicycle (Site Dependent) Improvement Analysis Accommodate Site Access Accommodate Adjacent Roadway and Intersection Function Alternatives Conclusions and Recommendations Including Mitigations Developer Commits to Traffic Counts Capacity Analyses Worksheets Traffic Control Needs Studies		Pedestrian Access Considerations		
Turning Movements - sufficient radius of turn Other Transit Considerations Rail, Bus and Bicycle (Site Dependent) Improvement Analysis Accommodate Site Access Accommodate Adjacent Roadway and Intersection Function Alternatives Conclusions and Recommendations Including Mitigations Developer Commits to Traffic Counts Capacity Analyses Worksheets Traffic Control Needs Studies Traffic Control Needs Studies	Truch Assess	Approach - delivery vehicles use (Identify)		
Improvement Analysis Accommodate Site Access Accommodate Adjacent Roadway and Intersection Function Alternatives Conclusions and Recommendations Including Mitigations Developer Commits to Traffic Counts Capacity Analyses Worksheets Traffic Control Needs Studies	Truck Access	Turning Movements - sufficient radius of turn		
Improvement Analysis Accommodate Adjacent Roadway and Intersection Function Alternatives Alternatives Conclusions and Recommendations Including Mitigations Developer Commits to Appendices Traffic Counts Capacity Analyses Worksheets Traffic Control Needs Studies	Other Transit Considerations			
Alternatives Alternatives Conclusions and Recommendations Including Mitigations Developer Commits to Appendices Traffic Counts Capacity Analyses Worksheets Traffic Control Needs Studies		Accommodate Site Access		
Conclusions and Recommendations Including Mitigations Developer Commits to Appendices Traffic Counts Capacity Analyses Worksheets Traffic Control Needs Studies	Improvement Analysis	Accommodate Adjacent Roadway and Intersection Function		
Appendices Traffic Counts Traffic Counts Capacity Analyses Worksheets Traffic Control Needs Studies Traffic Control Needs Studies		Alternatives		
Appendices Capacity Analyses Worksheets Traffic Control Needs Studies	Conclusions and Recommendations	Including Mitigations Developer Commits to		
Appendices Traffic Control Needs Studies		Traffic Counts		
I raffic Control Needs Studies	l	Capacity Analyses Worksheets		
Traffic Signal Needs Studies	Appendices			
		Traffic Signal Needs Studies		

Montana Department of Transportation Additional Systems Impact Information Checklist

Report Item	Details	
Right of Way (upon MDT request)	Chain of title with copies of Bargain and Sale deeds and corresponding full sized Certificate of Survey's (C.O.S.) for all owners beginning with the owner at the time of the last MDT project	
	Adjacent property approach location information (inventory of approaches in the impacted area)	
Hydraulic Analysis	See Checklist on Page 18	
	See Checklist on Page 14	
	Cultural Resources (Identify when requested)	
Environmental Analysis	Local Land use Plan (When Requested)	
Linnonmental Analysis	MTDEQ Storm water Discharge NOI Verification Letter - (Required if more than 1 acre disturbed)	
	Other Fed or State Agency Permits (DEQ, COE, FWP,)	
	Construction site Details for development (When Requested)	
Construction Analysis	Construction Details of Mitigation Facilities (When Requested)	
Work Zone Safety and Mobility Analysis	See Appendix A (Criteria for Defining Significant Projects) on pages 21-26	
work zone Salety and woonity Analysis	Applies to all agencies that receive Federal-aid Highway Funding	

GUIDELINES

As noted in the Introduction, the MDT Work Zone Safety and Mobility Policy, as written in Management Memo dated February 12, 2015, provides an opportunity to increase safety for MDT employees, construction workers, and the public while improving the mobility of the traveling public and our goods and services.

All construction, maintenance, and utility work on Montana highways require a Transportation Management Plan (TMP). The amount of detail that is included in the TMP varies depending on the anticipated level of impact of the construction zone on the highway users and others who depend on the highway corridor. These considerations are further explained in the guidance that follows.

Significant Projects

A significant project is one that alone or in combination with other concurrent projects nearby is anticipated to cause sustained construction zone impacts greater than what is considered acceptable based on MDT guidelines and engineering judgment. Significant projects require the highest level of planning and design considerations, and are those that fall into the Level 1 category as defined below:

Level 1: Significant regional impact for highway users and businesses

- Level 2: Moderate, localized impact to highway users, businesses, and adjacent properties
- Level 3: Little to no impact

The selection of an impact level is flexible, with the recognition that every project is unique. Many factors contribute to the level of impact resulting from construction zones. These include:

- Timing
- Location
- Potential impacts to highway users
- Exposure of workers

Level 1 (Significant Projects)

In general, a significant project is one for which

- Work impacts the traveling public at the regional level
- There are high user costs
- The construction project has a high level of public interest
- Construction work will directly impact a large number of travelers
- Construction will have high user cost impacts and the duration is usually very long
- Significant construction impacts occur, either alone or in combination with other projects

More specifically, construction work takes place on a Level 1 highway corridor, such as:

- □ Interstate routes through urban areas
- Non-interstate principal arterials within the federally designated urban areas
- AADT greater than 10,000 vehicles per day
- □ Corridors with high volumes of tourist and freight traffic

And includes:

- □ Through-lane closures for more than 3 continuous days
- □ Through-lane closures during morning, lunch time or evening peak directional traffic flow periods for more than 3 continuous days
- Impairment to critical movements at a major intersection for more than a 3-consecutive day period

Other factors that will indicate Level 1 significance:

- Concurrent timing with other projects in the same corridor resulting in compounded impacts
- High level of public interest, political influences, or tribal involvement
- □ Critical movements at major intersections impaired for more than 3 continuous days (not necessarily within the construction zone).
- Impacts to adjacent roadways, intersections, or interchanges (outside the project limits) that increase delay by 15 or more minutes or will cause noticeable queues to form in new locations.
- □ In a confined setting with no room for detours (for example, a road corridor confined by a steep cut on one side and a river on the other)
- Major highway through an urban area with no alternate accesses for businesses
- □ Construction impacts are anticipated to be significant
- □ In an area with safety concerns

Examples of Level 1, or Significant, work can include: major corridor reconstruction, full or partial roadway closures on high volume facilities, major bridge repair, reconstruction or mill/fill operations on urban arterials, intersection or interchange work causing impact to other intersections, repaving projects that require lane closures for more than three days and result in significant increases in congestion, and other high impact road work.

Level 2

Level 2, or moderate, impacts occur when:

- Work impacts the traveling public at the local level
- There are low to moderate user costs
- It has a moderate level of public interest

• It will directly impact a moderate level of travelers

More specifically, construction work takes place on a Level 2 highway corridor, such as:

- □ Rural interstate routes
- □ Non-interstate National Highway (NH) routes
- Projects on through roadways in any incorporated city/town
- Corridors with a mix of tourist and freight traffic
- Routes with an Annual Average Daily Traffic (AADT) greater than 3,000 and less than 10,000 vehicles per day

And will have:

- □ Moderate to long durations
- Lane closures or detours with the potential for delay
- □ Moderate level of worker exposure

Examples of Level 2 work can include: Repaving work on roadways on the National Highway System (NHS) with moderate AADT, mill/fill operations that require lane closures for several days, minor bridge repair, shoulder repair or spot reconstruction on roadways with moderate to high AADT and in areas with safety concerns, minor interchange or intersection work, etc.

Level 3

Level 3 or minor impacts occur when:

- Work impacts the traveling public to a small degree
- There are low user costs
- Public interest is low and AADT is low
- Duration of work is short to moderate
- Construction zones can be mobile, and typically this work is recurring

Examples of Level 3 work can include: Low impact striping work, guardrail repair, minor shoulder repair, pothole patching, very minor joint sealing, minor bridge painting, sign repair, mowing, off-system bridge replacement, traffic signal work, reconstruction work on low volume roadways, and other short duration or low impact work.

WZSM IMPACT LEVELS

LEVEL 1 (SIGNIFICANT PROJECT)			
High user costs TMP Components			
High interest level – statewide/interstate implications • Traffic Control Plan (TCP)			
Political	Transportation Operations		
Long duration and closures	(TO)		
Level 1 corridor (see Corridor Levels tables below)	 Public Information (PI) 		
Significant construction impacts, either alone or in combination with other projects			

LEVEL 2 (MODERATE IMPACTS)			
Low to moderate user costs	TMP Components		
Moderate interest level – mainly at the local level	• TCP		
Moderate to long duration and lane closures	 TO (include in TCP) 		
Level 2 corridor (see Corridor Levels tables	• PI		
below)			
LEVEL 3 (MINOR IMPA	ACTS)		
Low user costs	TMP Components		
Low interest level – only local involvement	• TCP		
Short to moderate duration with minor lane	 PI optional 		
closures			
Minimal disruptions			

CORRIDOR LEVELS

	Route/Functional Classification	Location	Traffic Volumes	Other Considerations
Level 1	NHS Interstate/Interstate NHS Non- interstate/Principal Arterial	Urban setting or Confined setting	AADT >10,000 Local+Freight+Tourist	Politically important Safety concerns
Level 2	NHS Interstate/Rural NHS Non-interstate/Rural Primary/Minor Arterial	Through incorporated city or town	3,000 < AADT < 10,000 Local+Freight or Local+Tourist	Safety concerns
Level 3	All other roadways			

Work Zone Safety and Mobility Requirements

A TMP is required for every construction and maintenance project. Each TMP will include up to three components, depending on the level of impact as described above. These components are:

- Traffic Control Plan (TCP)
- Transportation Operations (TO)
- Public Information (PI)

TMP COMPONENTS	Traffic Control Plan (TCP)	Transportation Operations (TO)	Public Information (PI)
LEVEL 1 Significant Projects	Required	Required	Required
LEVEL 2	Required	Include brief description in TCP	Encouraged
LEVEL 3	Required	Not necessary	Consider minor strategies

Transportation Management Plan

A TMP lays out a set of coordinated transportation management strategies and describes how they will be used to manage the construction zone impacts of a

road project. The scope, content, and level of detail of a TMP may vary based on project impact level and the anticipated construction zone impacts of the project.

For **significant projects (Level 1)**, the TMP will consist of a Temporary Traffic Control plan (TCP) as well as Transportation Operations (TO) and Public Information (PI) components. A TCP addresses traffic safety and control through the construction zone. The TO component addresses sustained operations and management of the construction zone impact area, and the PI component addresses communication with the public and concerned stakeholders.

For projects that are **not classified as significant projects (Level 2 or 3)**, the TMP may consist only of a TCP. However, consider TO and PI strategies for these projects as well. Keys to a successful TMP are:

- Developing it as early as possible
- Using a multidisciplinary approach
- Ensuring communication and understanding between all entities affected
- Implementing, monitoring, and revising the TMP throughout the life of project
- Assessing the performance of the TMP strategies and execution

Developing the TMP will involve identifying applicable strategies to manage the impacts of the construction zone. The costs for the management strategies need to be incorporated in early project estimates and the budgeting process to ensure that funding is available for the TMP implementation. Steps for developing the TMP are outlined in the TMP Development Process, TMP Worksheet, and TMP Help Guide tools, located on the MDT Work Zone webpage (See Toolbox).

Traffic Control Plan

A TCP is required for every Project. The level of detail will vary dependent on the complexity of the Project. Standard specifications and detailed drawings along with site-specific considerations provide adequate guidance for most projects. Attention should be placed on producing special provisions that manage the critical aspects of operations.

Transportation Operations Component

The TMP team will review and consider the following Transportation Operations strategy areas to mitigate construction zone impacts.

- Demand Management
- Corridor/Network Management
- Construction Zone Safety Management
- Traffic/Incident Management and Enforcement

Public Information Component

The size and nature of the PI Component will be determined by the characteristics of a project, its location, and the anticipated construction impacts. Aspects to consider include size and duration of construction, the amount of

delay anticipated, special traffic and safety conditions such as heavy truck traffic, agricultural use, wide and oversized loads, and disruptions to other modes and key facilities such as airports, stadiums, hospitals, and business accesses. The level of public involvement will depend on the nature of the project. Informing the public can begin in planning and continue through design. Public information and outreach effort during construction involve communicating with road users, the general public, area residents and businesses, and appropriate public entities to explain the road construction project and its implications for safety and mobility.

MDT attempts to provide accommodations for any known disability that may interfere with a person participating in any service, program or activity of the Department. Alternative accessible formats of this information will be provided upon request. For further information call (406) 444-6331 or TDD (800) 335-7592.