

MONTANA RIGHT-OF-WAY DESIGN MANUAL

Appendix P – Condemnation Plans and Exhibit Samples

Appendix P CONDEMNATION PLANS AND EXHIBIT SAMPLES

Table of Contents

		<u>Page</u>
APPENDIX P	CONDEMNATION PLANS & EXHIBIT SAMPLES	P-1
	Plan Sheets before Condemnation Revisions	P-1
	Exhibits and Deeds before Condemnation Revisions	P-4
	Plan Sheets after Condemnation Revisions	P-11
	Exhibits and Condemnation Forms after Revisions	P-14

ſ							OWNE	RSHIP										To proper	the R/W plans for condemnation, all
	PARCEL	NAME	ADDRESS	TOTAL	AREA		R/W AREA	EX. EA	SE. AREA		AREA	LI	REM. EFT	AINDER RIGHT	CONST.	PMT. AREA	EASE.	ARE CONSTRUCTIO	n permits must be revised to temporar
	1 ME	EW HORIZON ENTERPRISES, INC. A	4259 GREENHORN COURT, RENO NV 89509	METRIC 64. 750+ha	ENGLISH	METRIC	ENGLISH 0.97 AC	METRIC	ENGLISH	METRIC	ENGLISH 0.97 AC	METRIC			METRIC 2, 118 h	ENGLISH 5.23 AC	METRIC		utilizing the blue sheet process. s shown after the condemnation
		NEVADA CORPORATION									2, 47 AC							revision pro	ocess with temporary easements
IN E		NEVADA CORPORATION	4259 GREENHORN COURT, RENO NV 89509	64.750+ha	1 160.00+A										0.329 F			replacing c	onstruction permits.
PART	1 & 2 CO	OMB INATION				1.393 ha	3.44 AC			1.393 ha	3.44 AC	<u> </u>			2.447 F	6.04 AC			See Section 26-2.1
NONTANA DEPARTMENT OF TRANSPORTATION	3 AU	UDREY K. & JACK A. PARKS	BOX 244 COLUMBUS MT, 59019	64.750+ha	160.00+AC	3.065 ha	7.57 AC	2.283 ha	5.64 AC	0.782 ha	1.93 AC				0.252 h	0.62 AC	K 0. 184 ha	K 0.45 AC 10-13	-
OF TR	4 SE	EATTLE CATTLE, LLC	1006 ROSEMONT BOULEVARD, BELLEVUE , WA 98008	64.750+ha	160.00+A	C2.001 ha	4.95 AC	0.902 ha	2.23 AC	1.099 ha	2.72 AC				0.046 F	0.11 AC		10, 11	- -
	5 LA	AURIANN W. COONEY	P.O. BOX 1020 BIG TIMBER, MT 59011	64.750+ha	160.00+A	C1.108 ha	2.74 AC			1.108 ha	2.74 AC				*0.092 F	* 0.23 AC	A 0. 017 ha	A 0.04 AC 14,15	
	6 TH	HOMAS P. BAUR	735 S. JASON ST., DENVER, CO 80223	64.750+ha	160.00+A	C0.510 ha	1.26 AC			0.510 ha	1.26 AC				0.675 h	1.67 AC	B 0.012 ha	B 0.03 AC 13.14	
THE STREET	7 BE	ENNIE L. & LOLA L. MARTIN	BOX 1191, BIG TIMBER, MT 59011	7.846 ha	19.388 AC	0.480 ha	1.19 AC			0.480 ha	1.19 AC	7.366 ha	18.198 AC				C 0.009 ha	C 0.02 AC 13	
AWA	8 RO	OBERT W. PELATT & KAREN OSEN PELATT	2347 CINNABAR AVE., PHOENIX, AZ 85028	7.001 ha	17.299 A	C 0.066 ha	0.16 AC			0.066 ha	0,16 AC	6.935 ha	17.139 AC					13, 14	-
CAD J	RE	EVOCABLE LIVING TRUST	BOX 244 COLUMBUS MT, 59019	64.750+ha				1.453 ha	3.59 AC	0.411 hg	1.02 AC				0.414 F	ng 1.02 AC	D.O. 011 ba	D 0.03 AC 14,15	
محرق			STATE OF THE STATE	0 11 120 1110	100.00.7														
ě	3 & 9 CC						12.18 AC	3.736 ha	9.23 AC	1.193 ha	2.95 AC				0.666 F			0.48 AC 10-15	1
<u>.</u>			HC 87, BOX 2150 A, BIG TIMBER, MT 59011	64.750+ha	160.00+A	С									0.041 F	0.10 AC		16	_
1300	11 DA	AVID S. & EMILY R. LARSON	HC 87, BOX 2141, BIG TIMBER, MT 59011	64.750+ha	160.00+AC	3.852 ha	9.52 AC	0.746 ha	1.84 AC	3.106 ha	7.68 AC						E 0.036 ha	E 0.09 AC 15.16	=
رة	12 JA	AMES K. TYLER	HC 89 BOX 4310, BIG TIMBER, MT 59011	57.801 ha	142.83 AC										0.026 F	0.06 AC		16, 17	-
1300	13 MI	ICHAEL S. & DARLENE M. SANDERS	HC 88 BOX 3616, BIG TIMBER, MT 59011	34.135 ha	84.35 AC	2.542 ha	6.29 AC	0.059 ha	0.15 AC	2.483 ha	6.14 AC	31.593 ha	78.06 AC		0.488 F	1.21 AC	F 0.063 ha	F 0.16 AC 16,17	
	14 DA	AVID A. RAY & ANN McCANN RAY	HC 87, BOX 2150 A, BIG TIMBER, MT 59011												0.071 F	0.18 AC		17-19	
	15 PL	LAGGEMEYER FAMILY TRUST	HC 87 BOX 2158, BIG TIMBER, MT 59011	64.750+ha	160.00+AC	8.013 ha	19.80 AC			8.013 ha	19.80 AC				* 1.802 F	a * 4.45 AC	G 0.292 ha	GO. 72 AC. 17-23	
	16 DE	EPUY ENTERPRISES, INC	ROUTE 38, BOX 2267, LIVINGSTON, MT 59047	64.750+ha	160.00+AC	5.641 ha	13.94 AC	5.194 ha	12.84 AC	0.447 ha	1.10 AC				*0.073 H	a *0.19 AC		19-22	
	17 LA	ARRY W. PLAGGEMEYER & SHAWNA J.	HC 87, BOX 2157, BIG TIMBER, MT 59011	64.750+ha	160 00+40	8 338 ba	23.07 AC	6 092 ba	15 O5 AC	3 246 ba	B 03 AC				# 1 206 b	ng # 2.98 AC	1.0.143.54	I 0.35 AC 22-25	* TEMPORARY EASEMENT
	PL	LAGGEMEYER						9. 032 Hg	19.09 AC										
	KA	ORRIS J. JOHNSON, ½INTEREST AREN E. JOHNSON, ½INTEREST		64.750+ha						0.299 Ha	0.63 AC				1.730 F	4.27 AC		24-27	
		ATT V. CREMER, GEORGE L. CREMER, JR. RONDA C. JOHNSTON	P.O. BOX 278, MELVILLE, MT 59055	64.750+ha	160.00+AC	FOR OWNER	R NOTIFICATIO	N ONLY										25-27	_
0	20 CR	REMER RODEO LAND & LIVESTOCK CO.	MELVILLE, MT 59055	64.750+ha	160.00+AC	13.446 hc	33.23 AC	9.700 h	d 23.97 A	3.746 h	9.26 A	3			* 1.378 h	*3.41 AC	0.232 ha	0.57 AC 27-30	-
	21 UN	NKNOWN				FOR OWNE	R NOTIFICATIO	ON ONLY										19	
w Ow	22 PA	AUL PFAU	9715 SHADOW ISLAND DR, SHADOW HILLS, CA 91040			FOR OWNE	R NOTIFICATIO	ON ONLY										15, 16	
			P.O. BOX 1063, BIG TIMBER, MT 59011															21	
	(5	SIGN, PERMIT # 05920)																	J
0.02 PW			A TO BE ACQUIRED IN THE NAME OF V B 0.010 ha (0.02 AC) TO BE ACQUIR C TO BE ACQUIRED IN THE NAME OF P D TO BE ACQUIRED IN THE NAME OF P E TO BE ACQUIRED IN THE NAME OF P F TO BE ACQUIRED IN THE NAME OF P G 0.024 ha (0.06 AC.) STA. 104+ ALSO AS A CONSTRUCTION PERMIT II O.268 ha (0.66 AC.) TO BE ACQUIR I 0.117 ha (0.29 AC) TO BE ACQUIR O.010 ha (0.02 AC) TO BE ACQUIR O.016 ha (0.04 AC) TO BE ACQUIR O.016 ha (0.04 AC) TO BE ACQUIR O.016 ha (0.04 AC) TO BE ACQUIR	RED IN THE RED IN THE PARCEL 6 PARCELS 5 PARCEL 10. SWEET GRAS: 12 - 104+33 N THE NAME JIRED IN THE	NAME OF NAME OF & 6 ETAL. S COUNTY 6 TO BR , E OF MONT E NAME OF	PARCEL 7 PARCELS ! ACQUIRED A ANA DEPAR THE MON'	AS EASEMENT ATMENT OF T TANA DEPAR					2. THI	E PROPOSED	ENTS ARE METRIC EXCEPT R/W LINE WHERE A SPIR USED IS A CHORD RATHE! INVE.	AL CURVE	5/9/03 BACKSLO CONSTRU	PE LIMITS INC CTION LIMITS!	LUDE ROUNDING TO GE GET SECTION OF FILE TO BE FILE TO B	DEPARTMENT OF TRANSPORTATION
3: 39:			K TO BE ACQUIRED IN THE NAME OF F	PARCEL 5								3. THI Pui 4. Ali	E ENGLISH A RPOSES ONLY L STATIONS	AREAS ARE FOR INFORMAT		MAP REV	/02 12/18/0		

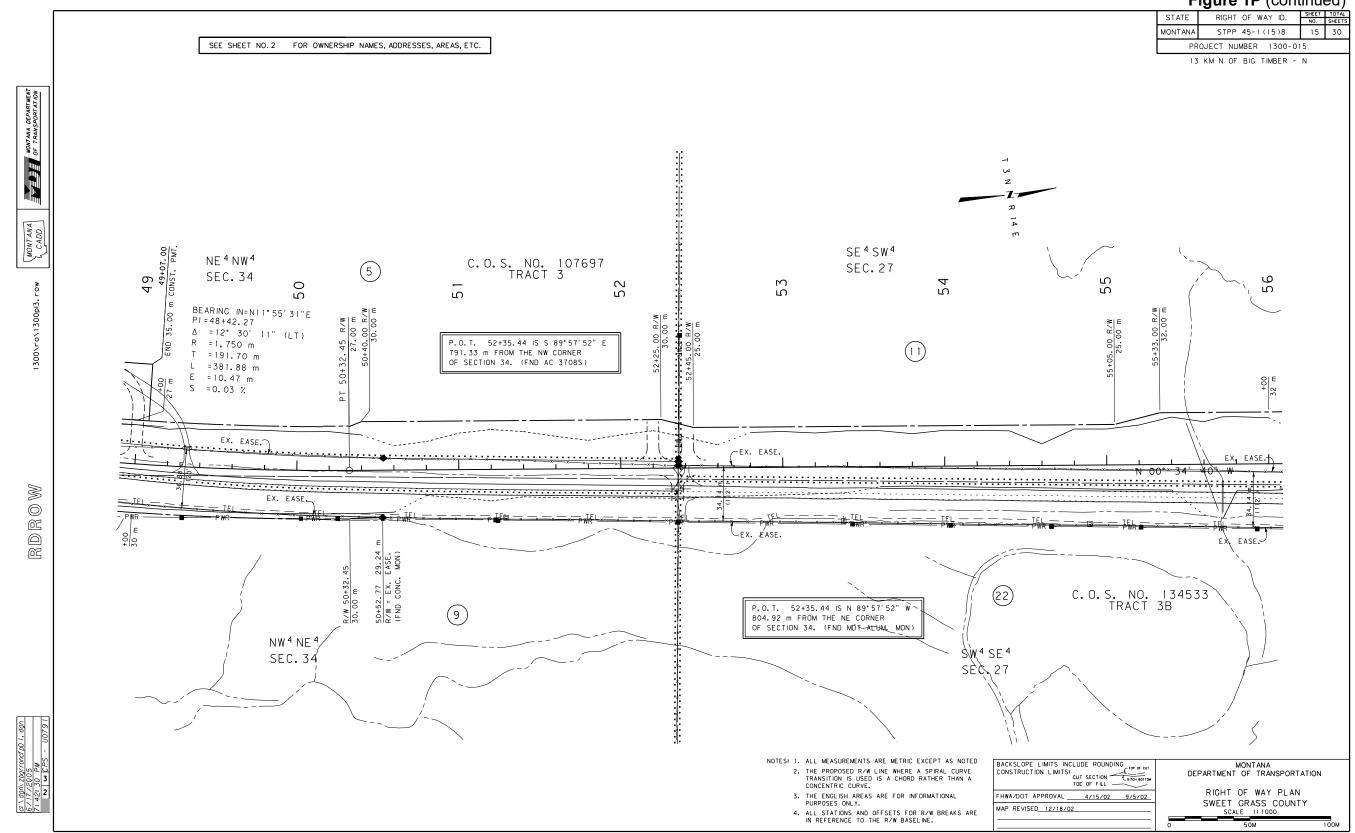
P-2 APPENDIX P

PLAN SHEETS BEFORE CONDEMNATION REVISIONS

Figure 1P STATE MONTANA STPP 45-1(15)8 SEE SHEET NO. 2 FOR OWNERSHIP NAMES, ADDRESSES, AREAS, ETC. PROJECT NUMBER 1300-015 13 KM N OF BIG TIMBER - N NE ⁴ NW ⁴ SEC. 34 NE A SW4 NO. SE⁴NW⁴ C.O.S. NO. 107697 PLAT NO+ *10*3708 SEC. 34 SEC. 34 42 46 BEARING OUT=NOO" 34' 40" WOO PI=48+42.27 R/W 46+00.00 90 m Δ = 12° 30' 46+50.57 IS N 01*58'07" W =1,750 m 1034:05m FROM THE SI/4 CORNER OF SECTION 34. JEND MDT ALUM. CAP) =191.70 m =381.88 m =10.47 m =0.03 % EX. EASE. EX: EASE. \mathbb{R} R/W 47+60. 32.00 m 9 END 10 NW⁴ NE⁴ SW⁴NE⁴ NW⁴ SE⁴ SEC.34 SEC. 34 SEC. 34 NOTES: 1. ALL MEASUREMENTS ARE METRIC EXCEPT AS NOTED BACKSLOPE LIMITS INCLUDE ROUNDING
CONSTRUCTION LIMITS:
CUT SECTION
TOE OF FILL MONTANA DEPARTMENT OF TRANSPORTATION THE PROPOSED R/W LINE WHERE A SPIRAL CURVE TRANSITION IS USED IS A CHORD RATHER THAN A CONCENTRIC CURVE. RIGHT OF WAY PLAN 3. THE ENGLISH AREAS ARE FOR INFORMATIONAL PURPOSES ONLY. FHWA/DOT APPROVAL 4/15/02 9/5/02 SWEET GRASS COUNTY 4. ALL STATIONS AND OFFSETS FOR R/W BREAKS ARE IN REFERENCE TO THE R/W BASELINE. MAP REVISED 12/1/02 12/31/02

PLAN SHEETS BEFORE CONDEMNATION REVISIONS

Figure 1P (continued)



P-4 APPENDIX P

PLAN SHEETS BEFORE CONDEMNATION REVISIONS

Figure 1P (continued)

Montana Department of Transportation Right-of-Way Bureau PO Box 201001 Helena, MT 59620-100

ROW/Forms\PIn\521 Revised 11/06/09

State of Montana Department of Transportation

Right-of-Way Bureau 2701 Prospect Avenue PO Box 201001 Helena, MT 59620-1001

R/W ID: STPP 45-1(15)8 Parcel No.: 5 County: Sweet Grass

Designation: 13 km N of Big Timber - North

Project No.: 1300-015

Bargain and Sale Deed

This Deed, made this	day of	, 20	, in consideratior
of the sum of One Dollar	(\$1.00) and other go	ood and valuable cons	ideration now paid
the receipt of which is ac	knowledged, witnes	sses that,	

does hereby grant, bargain, sell and convey to the Montana Department of Transportation the following-described real property:

Parcel No. 5 on Montana Department of Transportation Project STPP 45-1(15)8, as shown on the Right-of-Way plan for said project recorded in the office of the County Clerk and Recorder of Sweet Grass County, Montana. Said parcel is also described as a tract of land within Tracts 2 and 3 of Certificate of Survey No. 107697 situated in the E½NW¼ and NW¼NE¼ of Section 34 Township 3 North Range 14 East P.M.,M., Sweet Grass County, Montana as shown by the shaded area on the plat consisting of 2 sheets attached hereto and made a part hereof containing an area of 1.514 ha (3.74 acres) more or less.

Page 1 of 2

An easement to be acquired in the name of someone other than MDT should have a separate exhibit prepared with only the easement area shaded.

SEE SECTION 25-1.1.2

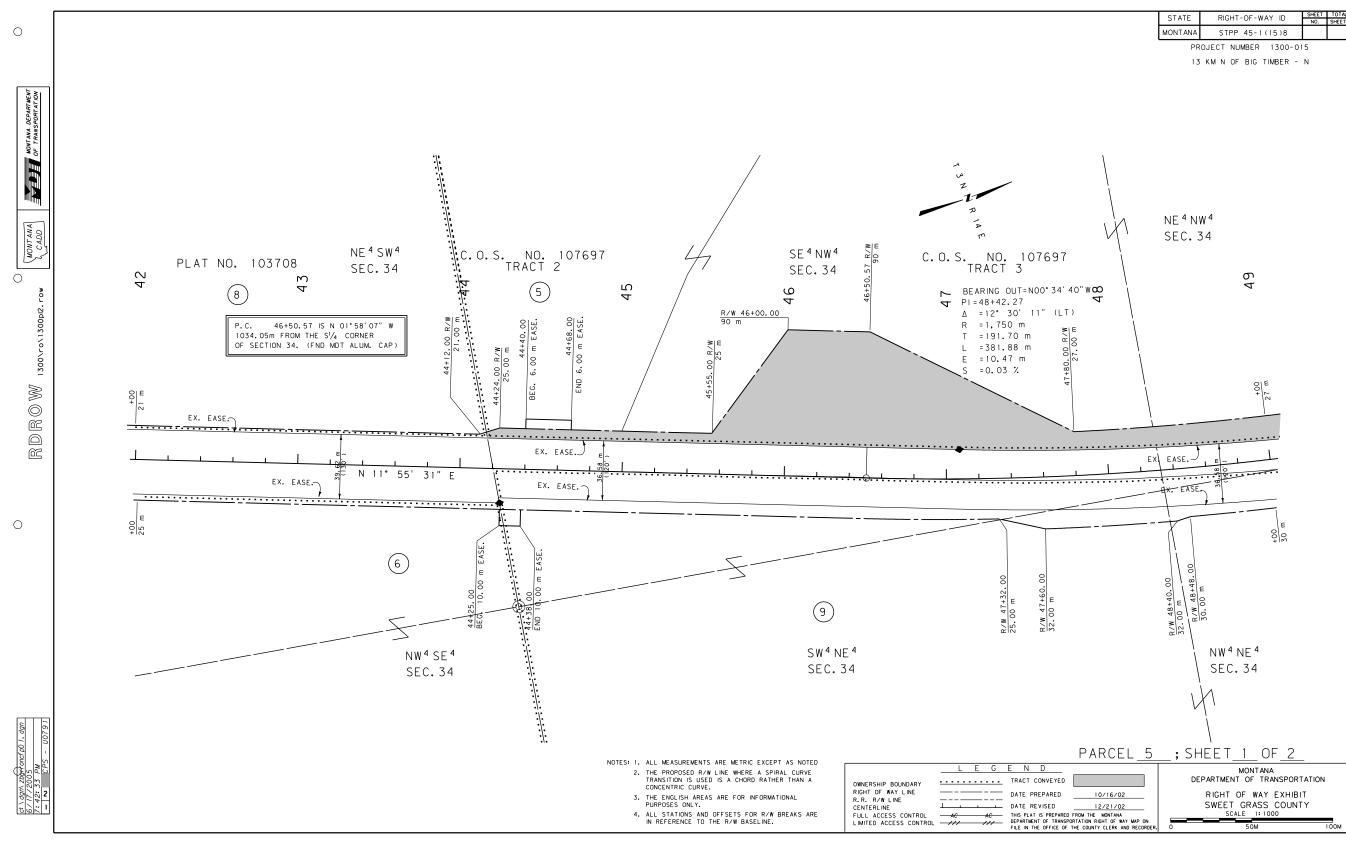
Parcel 5 exhibit includes an easement to be acquired in the name of someone other than MDT.

A r/w acquisition deed/exhibit is prepared

separate from the easement.

EXHIBITS AND DEEDS BEFORE CONDEMNATION REVISIONS

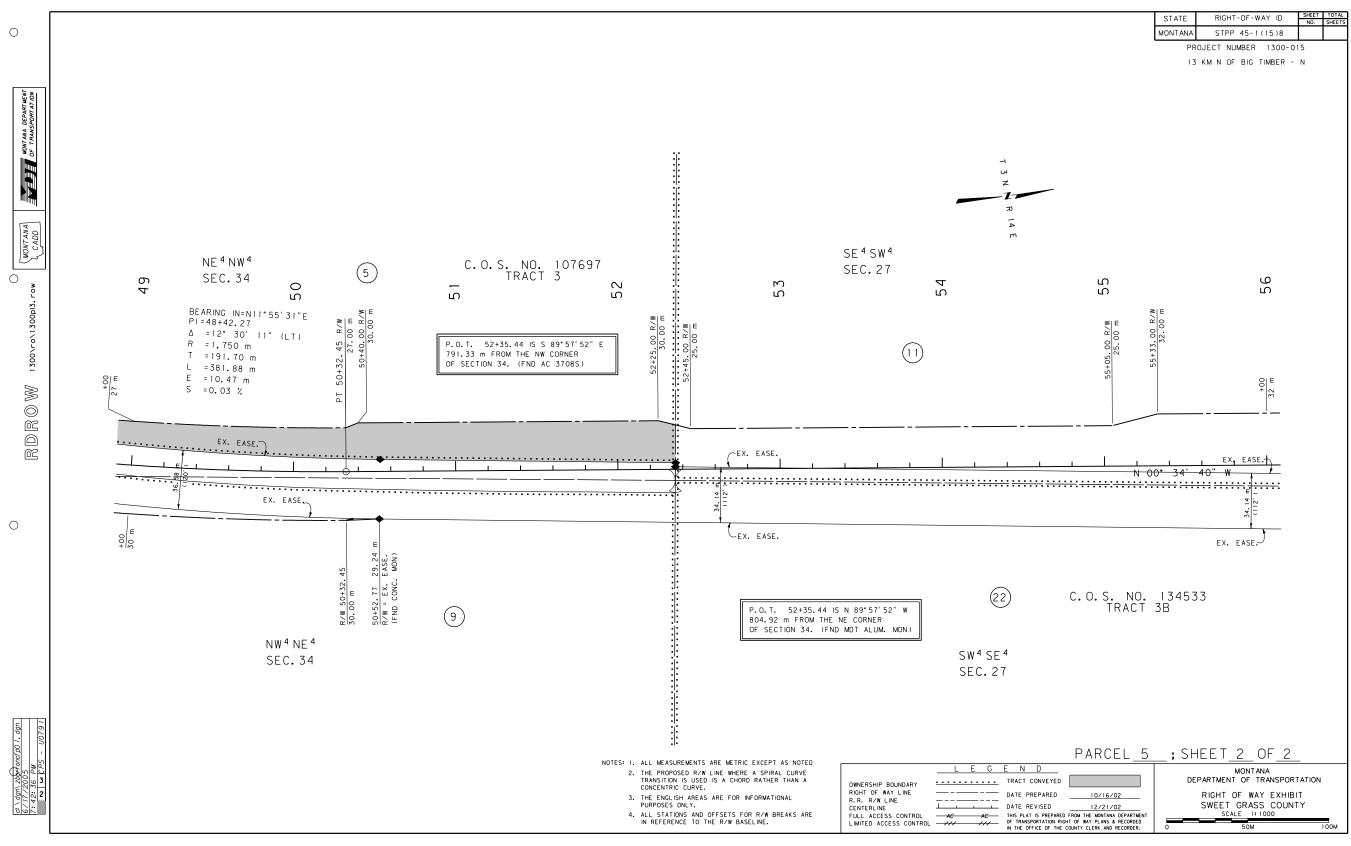
Bargain and Sale Deed	Parcel No.: 5
R/W ID: STPP 45-1(15)8	
Designation: 13 km N of Big Timber - N	1
and conveyed premises, together with the right to extract the	, all gas, oil and minerals beneath the surface of the above-described same, provided that in the exercise of such right, the surface thereof ception and reservation does not include sand, gravel and other road
irrigation systems, existing or as relocated, if any, including but	neirs, successors and assigns, all water, water rights, ditches, canals t not limited to, water stock or shares, bonds, certificates, contracts and ship, or any interest therein appurtenant to the land described therein, es of the Grantee(s).
To have and to hold the above-described and conveyed pre and appurtenances thereto, unto the Montana Department of T	emises, with all the reversions, remainders, tenements, hereditaments Transportation, and to its successors and assigns forever.
This Deed was executed on the date of its last acknowledgme	ent.
State of)	
State of) County of)	
This instrument was acknowledged before me on	(date)
by	,
(G	Grantor(s))
	Notary Signature Line
	Notary Printed Name
(Seal)	Notary Public for State of
	Residing at:
	My Commission Expires: / / 20
State of)	
)	
County of)	
This instrument was acknowledged before me on	(date)
by	(22.0)
by(G	Grantor(s))
	Notary Signature Line
(Seal)	Notary Printed Name
(Soal)	Notary Public for State of
	Residing at:
	My Commission Expires: / / 20
Recording Information	
D _e	age 2 of 2



EXHIBITS AND DEEDS BEFORE CONDEMNATION REVISIONS

Figure 3P

P-8 APPENDIX P



EXHIBITS AND DEEDS BEFORE CONDEMNATION REVISIONS

Figure 3P (continued)

Montana Department of Transportation Right-of-Way Bureau PO Box 201001 Helena, MT 59620-1001

ROW\Forms\PIn\526

Revised 11/06/09

State of Montana Department of Transportation

Right-of-Way Bureau 2701 Prospect Avenue PO Box 201001 Helena, MT 59620-1001

R/W ID: STPP 45-1(15)8 STPP Parcel No.: 5 **County: Sweet Grass**

45-1(15)8

Designation: 13 km N of Big Timber – N

Project No.: 1300-015

EASEMENT

This Easement made this	day of_		, 20_	, in con	sideration
of the sum of ONE DOLLAR	(\$1.00) and o	ther good and	valuable	e consider	ation now
paid, the receipt of which is a	cknowledged,	witnesses tha	t,		
does hereby grant, bargain, s	ell and convey	, unto			
does hereby grant, bargain, s	cii and convey	unto			
an easement for irrigation	purposes, lo	cated within	Parcel	No. 5 on	Montana
Department of Transportation	Project STPP	45-1(15)8, as	shown	on the Rig	ht-of-Way
plan for said project recorded	in the office of	of the Clerk ar	nd Recor	der of Sw	eet Grass
County, Montana. Said ease	ment covers a	nd embraces t	he follow	ving descri	bed land:
A	0 (0 ()		. 407/	207 :	
A tract of land within Tract	∠ of Certificat	e of Survey I	NO. 1076	597, situai	tea in the

SE¼NW¼ of Section 34, Township 3 North, Range 14 East, P.M.,M., Sweet Grass County, Montana, as shown by the shaded area on the plat, consisting of 1 sheet, attached hereto and made a part hereof, containing an area of 0.017 ha (0.04 acre), more or less.

Page 1 of 2

An easement to be acquired in the name of someone other than MDT should have a separate exhibit prepared with only the easement area shaded.

SEE SECTION 25-1.1.2

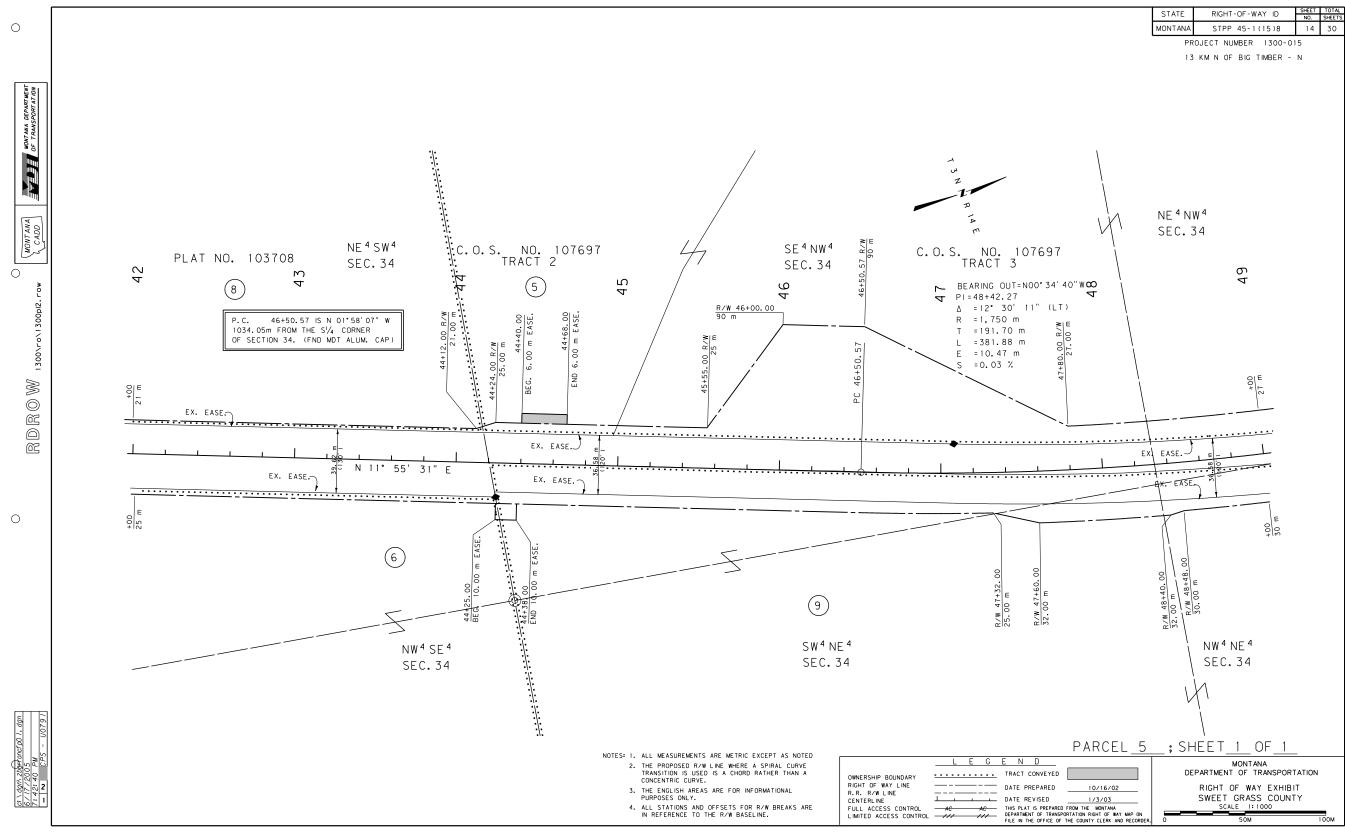
Parcel 5 includes an easement (Sta. 44+24 – 44+68 Lt.) to be acquired in the name of someone other than MDT.

EXHIBITS AND DEEDS BEFORE CONDEMNATION REVISIONS

Figure 4P

Easement			Parcel	No.: 5
R/W ID:	STPP 45-1(15)8			
Designation:	13 km N of Big Tim	ber - N		
TO HAVE AND TO	HOLD all of the above-described	property unto	the Grantee(s), and their heirs, successors and assign	s forever.
IN WITNESS WHEF	REOF			
Chaha af		,		
County of	acknowledged before me on	_)		
Tills illstrument was	acknowledged before the on		te)	
bv				
,			tor(s))	
			Notary Signature Line	
			redary digitatare Ente	
	(Seal)		Notary Printed Name	
	(Ocai)		Notary Public for State of	
			Residing at:	
			My Commission Expires: / / 20	0
State of		_)		
County of)		
This instrument was	acknowledged before me on			
		(da	te)	
by			((-))	
		(Gran	tor(s))	
			Notary Signature Line	
	(Seal)		Notary Printed Name	
			Notary Public for State of	
			Residing at:	
			My Commission Expires: / / 20	0
Recording Infor	mation			
Recording Inion	nadon			
		Paga	2 of 2	
		r aye	2 0, 2	

P-12 APPENDIX P

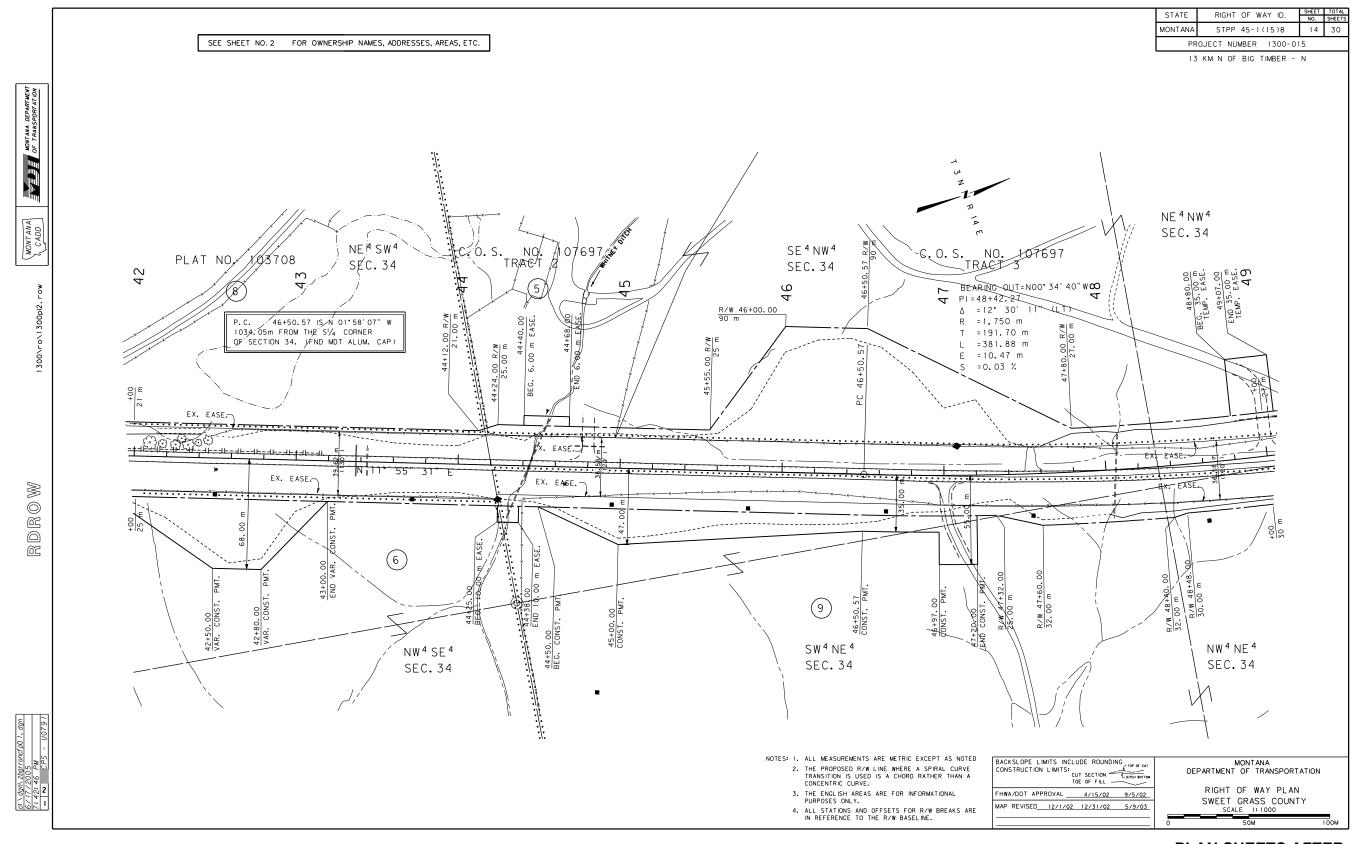


EXHIBITS AND DEEDS BEFORE CONDEMNATION REVISIONS

					OWNE	RSHIP											Ton	prepare the R/W plans for condemnation, al
	5	1000500	TOTAL	TOTAL AREA GROSS R/W AREA EX. EASE. AREA NET AREA REMAIN										CONST. PMT. AREA	EAS	E. ARE		istruction permits must be revised to tempor
PARC	EL NAME	ADDRESS	METRIC	ENGLISH	METRIC ENGLISH	METRIC	ENGLISH	METRIC	ENGLISH	METRIC LEF	ENGLISH	METRIC	GHT ENGLISH	METRIC ENGLISH	METRIC			sements utilizing the blue sheet process.
1	NEW HORIZON ENTERPRISES, INC. A	4259 GREENHORN COURT, RENO NV 89509	64. 750+h	a 160.00+A0	0.392 ha 0.97 AC			0.392 ha	0.97 AC	METRIC	LINGLISH	METRIC	ENGLISH	2.118 hg 5.23 AC		EN		arcel 5 is shown after the condemnation
	NEVADA CORPORATION																revis	ision process with temporary easements
2	NEW HORIZON ENTERPRISES, INC., A	4259 GREENHORN COURT, RENO NV 89509	64.750+h	d 160.00+AC	1.001 ha 2.47 AC			1.001 ha	2.47 AC					0.329 hd 0.81 AC			repla	lacing construction permits.
<u>۱</u> 8	NEVADA CORPORATION 2 COMBINATION		1		1.393 ha 3.44 AC			1.393 ha	3.44 AC					2.447 ha 6.04 AC				See Section 26-2
[ATA]						1										\mp	<u> </u>	
3	AUDREY K. & JACK A. PARKS	BOX 244 COLUMBUS MT, 59019	64.750+h	a 160.00+AC	3.065 ha 7.57 AC	2.283 ha	5.64 AC	0.782 ha	1.93 AC					0.252 ha 0.62 AC	K 0. 184 F	na K 0.	.45 AC	10-13
TRAI	CENTRE ONTE 110	LOOS DOSEMBLE DOMESTADO DELLEGADE MA COCCO	CA 75015	- 160 00146	2.001 ha 4.95 AC	0.000 5-	2 27 40	1 000 5-	0.70.10					0.046 5-1 0.11 46				10.11
4	SEATTLE CATTLE, LLC	1006 ROSEMONT BOULEVARD, BELLEVUE , WA 98008	64.750+h	d 160.00+AC	2.001 nd 4.95 AC	0.902 ha	2.23 AC	1.099 ha	2.72 AC					0.046 ha 0.11 AC	1			10, 11
5	LAURIANN W. COONEY	P.O. BOX 1020 BIG TIMBER, MT 59011	64.750+h	d 160.00+A0	1.108 ha 2.74 AC			1.108 ha	2.74 AC	İ	İ		Ì	*0.092 hg *0.23 AC	0.017 F	na 0.	.04 AC	14, 15
6	THOMAS P. BAUR	735 S. JASON ST., DENVER, CO 80223	64.750+h	d 160.00+A0	0.510 ha 1.26 AC			0.510 ha	1.26 AC					0.675 ha 1.67 AC	B 0. 012 r	na B 0.	.03 AC	13, 14
7	BENNIE L. & LOLA L. MARTIN	BOX 1191, BIG TIMBER, MT 59011	7.846 ha	19.388 AC	0.480 ha 1.19 AC			0.480 ha	1.19 AC	7. 366 ha	18.198 AC				C 0. 009 F	na C 0.	.02 AC	13
																	İ	
ADD 8		T 2347 CINNABAR AVE., PHOENIX, AZ 85028	7.001 h	d 17.299 AC	0.066 ha 0.16 AC			0.066 ha	0.16 AC	6.935 ha	17.139 AC							13, 14
9	REVOCABLE LIVING TRUST AUDREY K. & JACK A. PARKS	BOX 244 COLUMBUS MT, 59019	64.750+h	a 160, 00+A0	1.864 ha 4.61 AC	1.453 ha	3.59 AC	0.411 ha	1.02 AC					0.414 hg 1.02 AC	D 0. 011 r	ng D 0.	. 03 AC	14, 15
7-5/ <u> </u>	NONET IN a Short M Thinks	Son Elli Gozdingos irry 33013	01.130111	9 1001 00 110	11 00 1 110 110 110	11 133 110	31 00 710	0	11.02 110					0.111110 1102 110	<i>y</i> 0. 0	10 0 01	105 110	11,13
3 &	9 COMBINATION				4.929 ha 12.18 AC	3.736 ha	9.23 AC	1.193 ha	2.95 AC					0.666 ha 1.64 AC	0.195 r	na 0.	.48 AC	10-15
<u>د</u> ا	21112 1 2111 112 1111 2111	W2 07 DOV 0150 4 DIO THIRED NT 50044	64.750	150.00.15														15
<u> </u>	DAVID A. RAY AND ANN RAY	HC 87, BOX 2150 A, BIG TIMBER, MT 59011	64. /50+h	d 160.00+AC		1								0.041 ha 0.10 AC	1		-	16
<u>0</u> 11	DAVID S. & EMILY R. LARSON	HC 87, BOX 2141, BIG TIMBER, MT 59011	64. 750+ha	160.00+AC	3.852 ha 9.52 AC	0.746 ha	1.84 AC	3.106 ha	7.68 AC						E 0. 036 h	na E 0.	.09 AC	15, 16
12	JAMES K. TYLER	HC 89 BOX 4310, BIG TIMBER, MT 59011	57.801 ha	142.83 AC										0.026 hd 0.06 AC				16, 17
0 13	MICHAEL S. & DARLENE M. SANDERS	HC 88 BOX 3616, BIG TIMBER, MT 59011	34.135 ha	84.35 AC	2.542 ha 6.29 AC	0.059 ha	0.15 AC	2.483 ha	6.14 AC	31.593 ha	78.06 AC			0.488 ha 1.21 AC	F 0. 063 r	na F 0.	.16 AC	16, 17
-																		
14	DAVID A. RAY & ANN McCANN RAY	HC 87, BOX 2150 A, BIG TIMBER, MT 59011												0.071 ha 0.18 AC				17-19
16	PLAGGEMEYER FAMILY TRUST	HC 87 BOX 2158, BIG TIMBER, MT 59011	64 750+ba	160 00+40	8.013 hg 19.80 AC			0 013 bo	19.80 AC					* 1.802 hg * 4.45 AC	C 0 292 H	20 CO	72 AC	17-23
15	PLAGGEMETER FAMILT TRUST	THE OF BUX 2130, BIG TIMBER, MI 33011	64. 750+110	160.00+AC	8. 013 110 19. 80 AC			6. 013 Hu	19.80 AC					* 1.802 NO * 4.45 AC	0.292 1	10 60.	12 AC.	11-23
16	DEPUY ENTERPRISES, INC	ROUTE 38, BOX 2267, LIVINGSTON, MT 59047	64.750+ha	160.00+AC	5.641 ha 13.94 AC	5.194 ha	12.84 AC	0.447 ha	1.10 AC					*0.073 hg *0.19 AC				19-22
																		22-25 * TEMPORARY EASEMENT
17	LARRY W. PLAGGEMEYER & SHAWNA J. PLAGGEMEYER	HC 87, BOX 2157, BIG TIMBER, MT 59011	64.750+ha	160.00+AC	9.338 ha 23.07 AC	6.092 ha	15.05 AC	3.246 ha	8.02 AC					* 1.206 hg * 2.98 AC	0.143 F	na I O.	.35 AC	22-25 * TEMPORARY EASEMENT
18		BOX 159, MELVILLE ROUTE, BIG TIMBER, MT 59011	64.750+ha	160.00+AC	0.255 ha 0.63 AC			0.255 ha	0.63 AC					1.730 ha 4.27 AC				24-27
	KAREN E. JOHNSON, 1/2 INTEREST			1														
	MATT V. CREMER, GEORGE L. CREMER, JR. & RONDA C. JOHNSTON	. P.O. BOX 278, MELVILLE, MT 59055	64.750+ha	160.00+AC	FOR OWNER NOTIFICATIO	ONLY												25-27
20		MELVILLE, MT 59055	64.750+ha	160.00+AC	13.446 ha 33.23 AC	9.700 ho	23.97 AC	3.746 hc	9.26 AC					*1.378 ha *3.41 AC	0.232 r	na 0.	.57 AC	27-30
21	UNKNOWN		<u> </u>	<u> </u>	FOR OWNER NOTIFICATION	ONLY							<u> </u>			+		19
22	PAUL PFAU	9715 SHADOW ISLAND DR, SHADOW HILLS, CA 91040			FOR OWNER NOTIFICATION	ON ONLY												15, 16
<u>22</u>	1700 1170	STITE STANDON ISEMIO BILL STANDON MEES, ON STOTO			TON OWNER MOTH TONTIC	OIL OIL												13, 10
155		P.O. BOX 1063, BIG TIMBER, MT 59011																21
-	(SIGN, PERMIT # 05920)																	
1 6 2 0 0		B 0.010 ha (0.02 AC) TO BE ACOL 0.002 ha (0.01 AC) TO BE ACOL C TO BE ACQUIRED IN THE NAME OF D TO BE ACQUIRED IN THE NAME OF E TO BE ACQUIRED IN THE NAME OF F TO BE ACQUIRED IN THE NAME OF G 0.024 ha (0.06 AC.) STA. 1044 ALSO AS A CONSTRUCTION PERMIT 0.268 ha (0.66 AC.) TO BE ACQ	PARCEL 6 PARCELS 5 PARCEL 10, SWEET GRAS 12 - 104+3 IN THE NAM UIRED IN TH	E NAME OF & 6 , ETAL. SS COUNTY 36 TO BR A ME OF MONTA HE NAME OF	PARCELS 5 & 9 COUIRED AS EASEMENT NA DEPARTMENT OF T THE MONTANA DEPART	RASPORTAT TMENT OF T	ON RASPORTAT	ION	o.									
2 SPM 3 PM 2 SPS -		I 0.117 ha (0.29 AC) TO BE ACOL 0.010 ha (0.02 AC) TO BE ACOL 0.016 ha (0.04 AC) TO BE ACOL	IRED IN THE	E NAME OF E NAME OF E NAME OF	SMEET GRASS COUNTY THE BIG TIMBER CREEK THE MONTANA DEPARTM	K CANAL CO MENT OF TR	MPANY, ET ANSPORTAT	AL. ION	NO	TRAI CONI 3. THE	MEASUREMEN PROPOSED R NSITION IS US CENTRIC CURS ENGLISH ARE POSES ONLY.	R/W LINE WH SED IS A C VE. EAS ARE FO	HERE A SPIR. HORD RATHEI	ONAL FHWA/DO	T APPROVAL	TOE C	SECTION — OF FILL — 1/15/02	PARTMENT OF TRANSPORTATION RIGHT OF WAY PLAN SWEFT GRASS COUNTY
i i										4. ALL	POSES ONLY. STATIONS AI REFERENCE TO	ND OFFSETS	FOR R/W B BASELINE.	12/1	ISED <u>6/11</u> 1/02 12/18 1/03, 3/25/03	/02 12	2/31/02	2/12/03

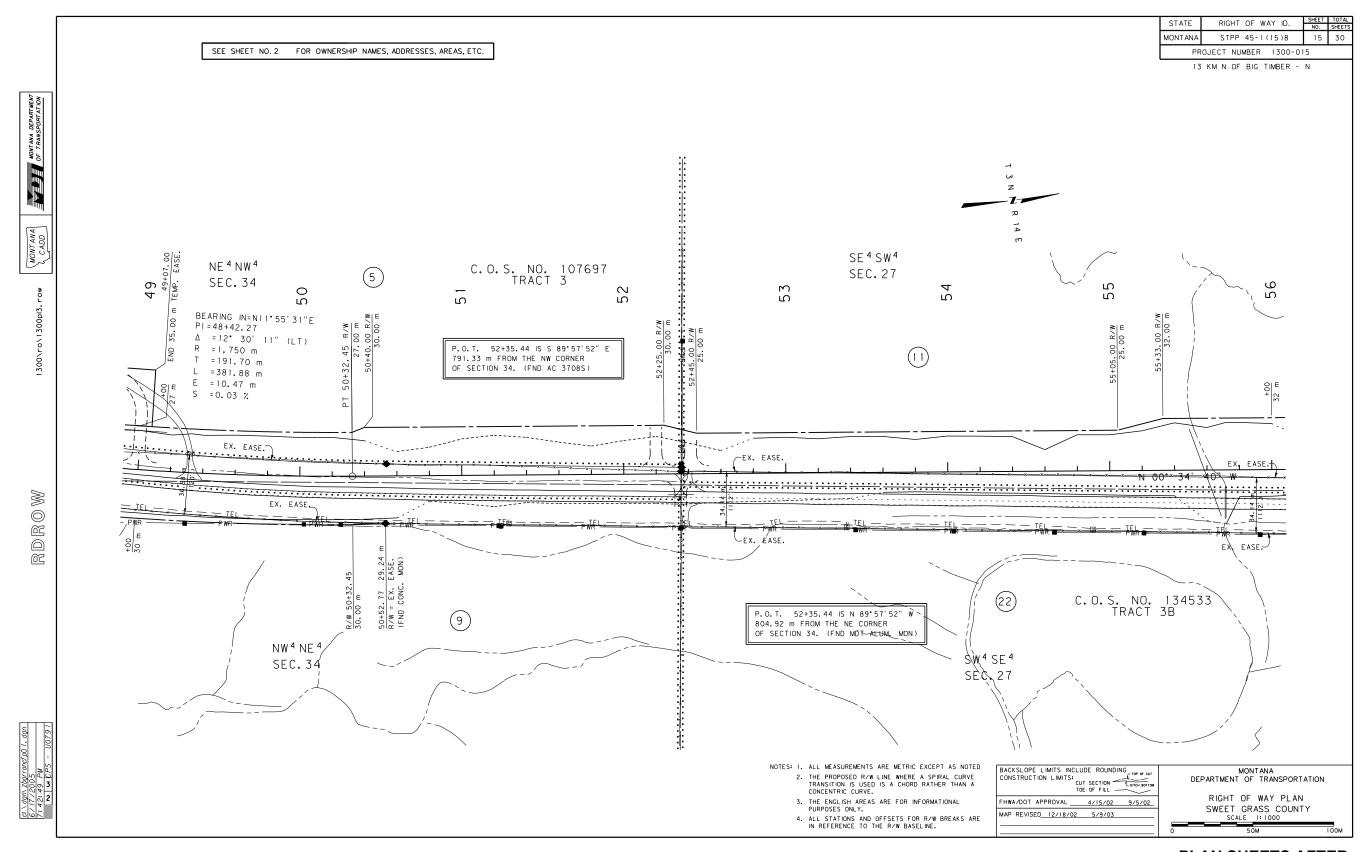
PLAN SHEETS AFTER CONDEMNATION REVISIONS

P-14 APPENDIX P



PLAN SHEETS AFTER CONDEMNATION REVISIONS

Figure 6P (continued)



PLAN SHEETS AFTER CONDEMNATION REVISIONS

Figure 6P (continued)

P-16 APPENDIX P

ROW/Forms\PIn\540 Revised 11/06/09

STPP 45-1(15)8, 13 km N of Big Timber – N, UPN 1300-015

"DESCRIPTION OF LAND REQUIRED FOR RIGHT-OF-WAY" PARCEL NO. 5 Lauriann W. Cooney

A tract of land required for Right-of-Way on Montana Department of Transportation Project STPP 45-1(15)8, more particularly described as follows:

Parcel No. 5 on Montana Department of Transportation Project STPP 45-1(15)8, as shown on the Right-of-Way plan for said project recorded in the office of the County Clerk and Recorder of Sweet Grass County, Montana. Said parcel is also described as a tract of land within Tracts 2 and 3 of Certificate of Survey No. 107697, situated in the E½NW¼ and NW¼NE¼ of Section 34, Township 3 North, Range 14 East, P.M.,M., Sweet Grass County, Montana, as shown by the shaded area on the plat, consisting of 2 sheet(s) attached hereto and made a part hereof, containing an area of 1.514 ha (3.74 acres), more or less.

A "Description of Land Required for R/W" form must be prepared. A "Temp/Perm Easement" form needs to be prepared for each easement. The total number of exhibit sheets included on this form should equal the number of all exhibit sheets showing r/w and easement acquisition.

SEE SECTION 26-2.3

EXHIBITS AND CONDEMNATION FORM AFTER REVISIONS

Figure 7P

ROW/Forms\PIn\542 Revised 11/06/09

PERMANENT EASEMENT

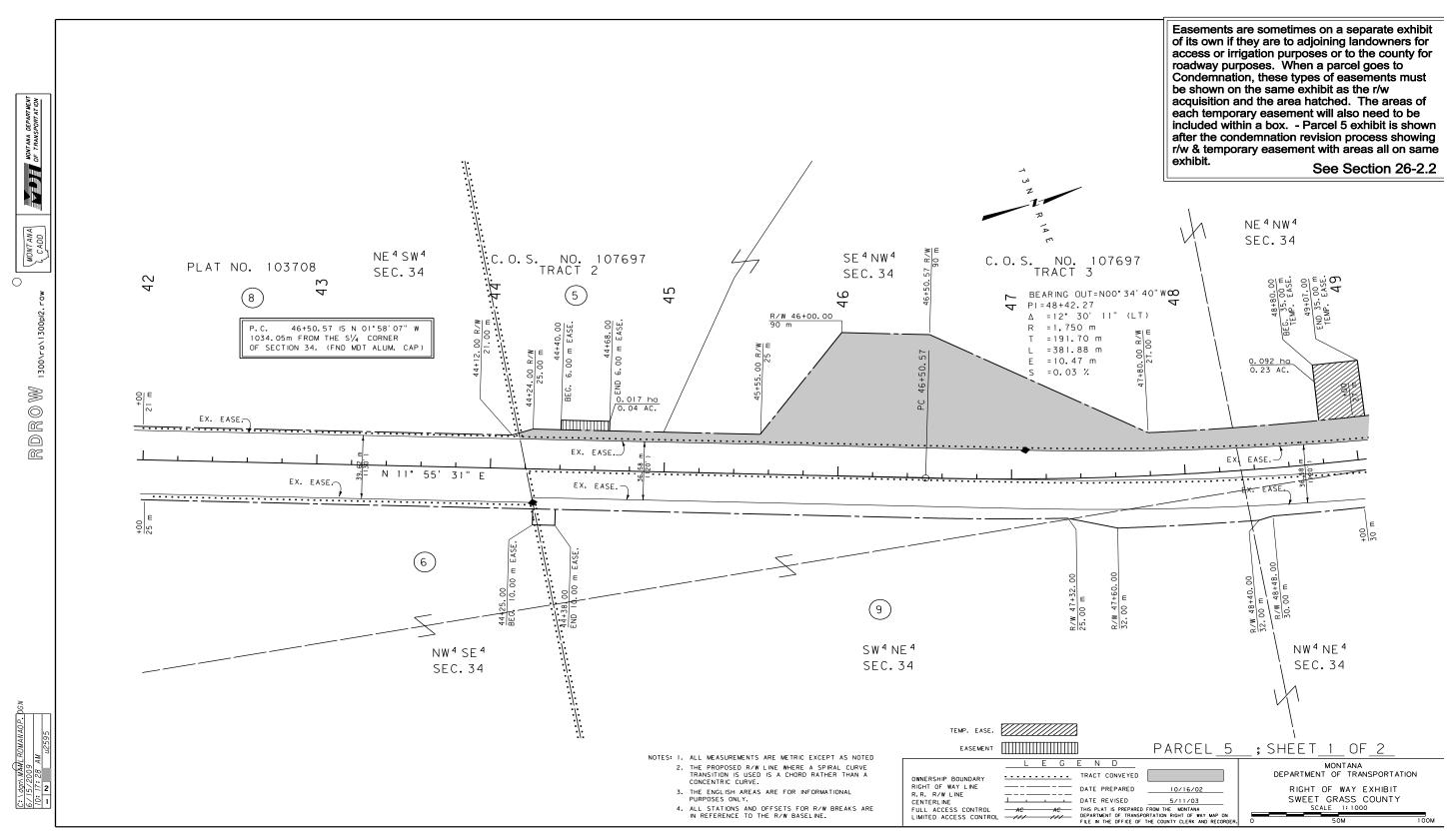
A tract of land required for a Permanent Easement on Montana Department of Transportation Project STPP 45-1(15)8, more particularly described as follows:

A tract of land for irrigation purposes within Tract 2 of Certificate of Survey No. 107697 situated in the SE¼NW¼ of Section 34, Township 3 North, Range 14 East, P.M.,M., Sweet Grass County, Montana, as shown by the hatched area on the plat, consisting of 5, sheet(s), attached hereto and made a part hereof, containing an area of 0.017 ha (0.04 acre), more or less.

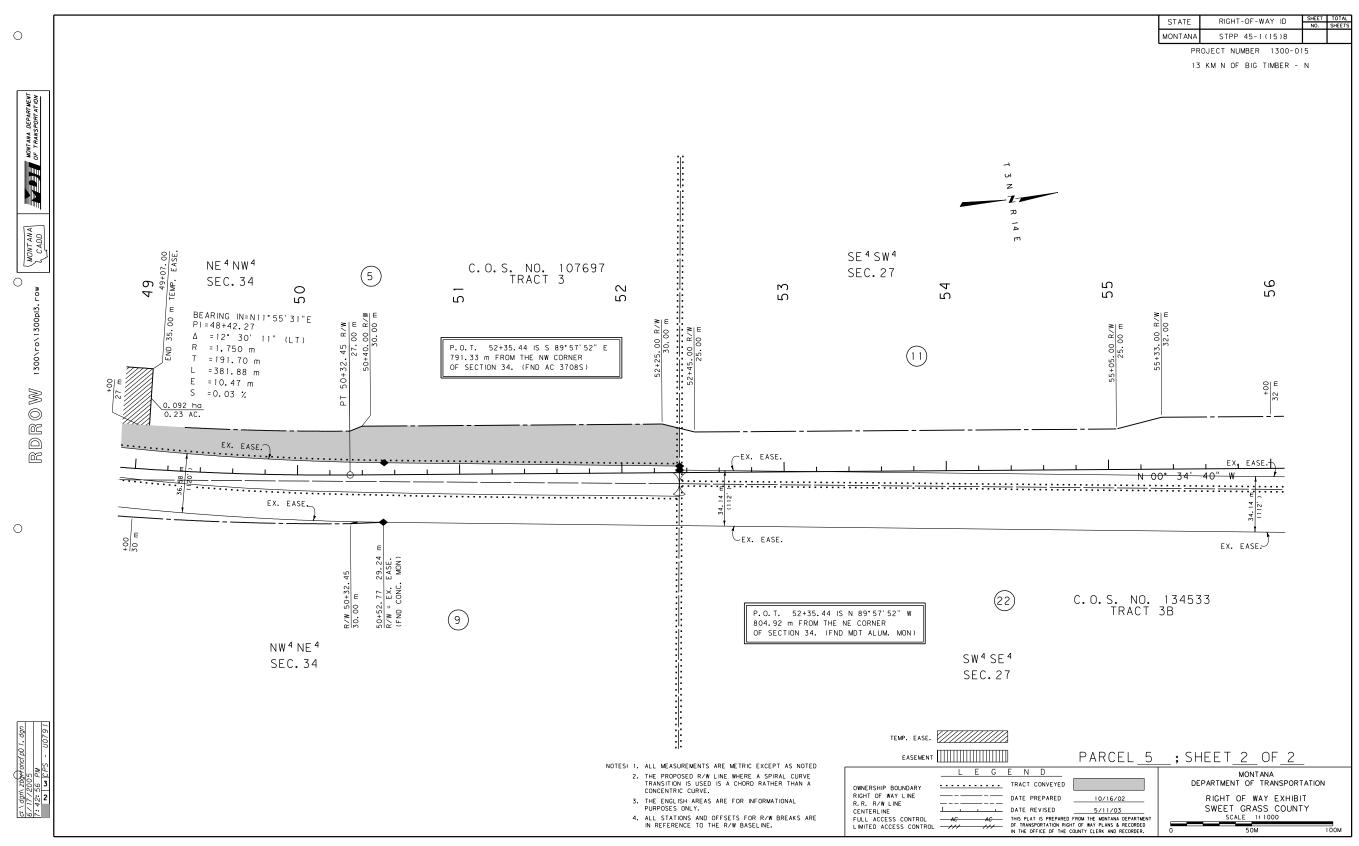
TEMPORARY EASEMENT

A tract of land required for a Temporary Easement on Montana Department of Transportation Project STPP 45-1(15)8, more particularly described as follows:

A tract of land for construction purposes within Tract 3 of Certificate of Survey No. 107697 situated in the NE¼NW¼ of Section 34, Township 3 North, Range 14 East, P.M.,M., Sweet Grass County, Montana, as shown by the hatched area on the plat, consisting of 5, sheet(s), attached hereto and made a part hereof, containing an area of 0.092 ha (0.23 acre), more or less.



EXHIBITS AND CONDEMNATION FORM AFTER REVISIONS



EXHIBITS AND CONDEMNATION FORM AFTER REVISIONS

Figure 8P (continued)